RAC AGENDA - April 2024

- Welcome, RAC Introductions and RAC Procedure
 RAC Chair
- Approval of Agenda and Minutes
 RAC Chair
- 3. Wildlife Board Meeting Update

- RAC Chair

4. Regional Update- DWR Regional Supervisor

Deer Permit Recommendations for 2024Dax Mangus, Big Game Coordinator

Once-in-a-Lifetime Permit Recommendations for 2024Rusty Robinson, OIAL Species Coordinator

7. Elk Permit Recommendations for 2024 - Dax Mangus, Big Game Coordinator

8. Antelope Permit Recommendations for 2024- Dax Mangus, Big Game Coordinator

9. Antlerless Permit Recommendations for 2024- Dax Mangus, Big Game Coordinator

Shed Antler Gathering Recommendations and Big Game Rule Amendments **ACTION**Rusty Robinson, OIAL Species Coordinator

11. 2024 CWMU Antlerless Permit Recommendations- Chad Wilson, Private Lands/Public Wildlife Coordinator

Regional Presentations Only

CWMU Units 4,5, & 6 report – NR Only INFORMATIONAL - Chad Wilson, Private Lands/Public Wildlife Coordinator

Meeting Locations

NR RAC – April 10th 6:00 PM
Weber County Commission Chambers
2380 Washington Blvd. Suite #240, Ogden
https://youtube.com/live/TbRy6NuQgoY

CR RAC – Thursday, April 11th 6:00 PM Wildlife Resources Conference Room 1115. N. Main Street, Springville https://youtube.com/live/62P2C5vuu7k

SR RAC – April 16th 6:00 PM Cedar Breaks Rm. Sharwin Smith Center Southern Utah University https://youtube.com/live/qDdeX9-GtFo WILDLIFE RESOURCES
INFORMATIONAL
INFORMATIONAL
ACTION
ACTION

ACTION

ACTION

ACTION

SER RAC – April 17th 6:00 PM John Wesley Powell Museum 1765 E. Main St., Green River https://youtube.com/live/yj5QSDR3xGE

NER RAC – April 18th 6:00 PM Wildlife Resources NER Office 318 North Vernal Ave., Vernal https://youtube.com/live/vJ8VcvNAsMs

Board Meeting – May 2nd 9:00 AM Eccles Wildlife Education Center, Farmington Bay https://youtube.com/live/QvH1qoTk1Qk



State of Utah

DEPARTMENT OF NATURAL RESOURCES

JOEL FERRY
Executive Director

Division of Wildlife Resources

J. SHIRLEY
Division Director

MEMORANDUM

TO: Utah Wildlife Board / Regional Advisory Councils

FROM: Dax Mangus, Big Game Coordinator

DATE: March 27, 2024

SUBJECT: Overview of 2024 buck deer permit recommendations

The attached tables summarize the Utah Division of Wildlife Resources' recommended permit allocations for the 2024 buck deer hunts. We've made these recommendations after evaluating 2023 harvest information, conducting post-hunt assessments of herd composition and monitoring winter conditions and survival.

The 2024 buck deer permit recommendations will help us achieve or maintain the objectives detailed in Utah's mule deer management plan for harvest size, animal quality and hunting opportunity. For specific information about how mule deer are managed, please visit https://wildlife.utah.gov/biggame and scroll down the page (to "Statewide big game management plans") to find the Utah Mule Deer Statewide Management Plan.

Below is a summary of the 2024 buck deer permit recommendations:

- 1) Utah has 31 general-season buck deer hunting units. There are 21 units with a post-season objective of 18-20 bucks per 100 does and 10 units with an objective of 15-17 bucks per 100 does. We are recommending permit decreases on three units, no change to permit numbers on 10 units and increases on the remaining 18 units. Statewide, we are recommending 71,525 general-season buck deer permits, which is 6,800 more permits than the 64,725 permits approved last year. Much of recommended increase comes from southern Utah, where we have seen two consecutive years of high survival and growth along with high post-season buck/doe ratios.
- 2) Utah's premium limited-entry deer units Henry Mtns and Paunsaugunt are managed for older bucks. (The management objective specifies that at least 40% of the harvested bucks should be 5 years old or older). The 3-year average for bucks in the harvest that are 5 years old or older is 79% for the Henry Mtns unit and 66% for the Paunsaugunt unit. We recommend no changes to permit numbers on the Henry Mtns (49 permits) and Paunsaugunt (135 permits).

- 3) Premium limited-entry deer units are managed for 40-55 bucks per 100 does post-season. We use management buck and cactus buck hunts to help manage the buck-to-doe ratio. We recommend no management buck permits on the Henry Mtns and an increase from 20 to 28 management buck permits on the Paunsaugunt. We recommend no change to the Paunsaugunt cactus buck permits (remaining at a total of 30 permits).
- 4) We recommend five permits per unit on the three handgun, archery, muzzleloader, shotgun, straight-walled rifle (HAMSS) units, for a total of 15 permits.
- 5) We recommend 38 additional limited-entry deer permits, increasing from 664 permits last year to 702 permits.
- 6) We recommend an increase of four limited-entry, late-season muzzleloader permits issued for general-season deer units. The recommendation would increase from 355 permits last year to 359 permits this year, with increases coming primarily from units in southern Utah and decreases coming from some units in northern Utah.
- 7) We recommend a decrease of 10 late-season muzzleloader deer permits for the hunt to target bucks with chronic wasting disease on the South Slope, Myton unit. This hunt had 30 permits last year and would decrease to 20 permits.

Please see the buck deer hunt recommendations in the hunt tables for a detailed breakdown of recommended permits and how they are allocated among weapon types and residents/non-residents.





2024 RECOMMENDED GENERAL SEASON BUCK DEER

| WILDLIFE RESOURCES | | | Bucks/100 Does | | | | Permits | |
|-----------------------------|-----------|------|----------------|------|----------------|-------|---------|------------------|
| General Season Units | Objective | 2021 | 2022 | 2023 | 3-Year Average | 2022 | 2023 | Recommended 2024 |
| Beaver | 18-20 | 14.8 | 17.3 | 20.4 | 17.5 | 1200 | 1200 | 1800 |
| Boulder/Kaiparowits | 18-20 | 20.5 | 24.6 | 30.8 | 25.3 | 1200 | 1200 | 2000 |
| Box Elder | 15-17 | 30.0 | 26.4 | 22.1 | 26.2 | 4000 | 4000 | 4600 |
| Cache | 15-17 | 22.0 | 20.4 | 18.8 | 20.4 | 6000 | 4100 | 4100 |
| Chalk Creek | 18-20 | 24.9 | 28.0 | 24.1 | 24.1 | _ | 2000 | 2000 |
| East Canyon | 18-20 | 27.8 | 24.2 | 21.9 | 21.9 | _ | 1700 | 1700 |
| Fillmore | 18-20 | 18.7 | 18.3 | 23.9 | 20.3 | 1400 | 1400 | 2100 |
| Fishlake | 18-20 | 20.4 | 21.4 | 24.3 | 22.0 | 750 | 750 | 1100 |
| Kamas | 18-20 | 20.9 | 24.1 | 23.0 | 22.7 | 2800 | 1700 | 1250 |
| La Sal, La Sal Mtns | 15-17 | 16.4 | 26.1 | 17.4 | 19.6 | 1200 | 1200 | 1400 |
| Manti/San Rafael | 15-17 | 20.1 | 22.0 | 18.9 | 20.3 | 7800 | 7800 | 8000 |
| Monroe | 18-20 | 16.7 | 18.4 | 20.8 | 18.6 | 650 | 650 | 850 |
| Morgan-South Rich | 18-20 | 26.6 | 28.6 | 21.3 | 21.3 | _ | 1400 | 1400 |
| Mt Dutton | 18-20 | 17.4 | 20.6 | 22.3 | 20.1 | 250 | 250 | 375 |
| Nebo | 15-17 | 21.0 | 21.0 | 17.4 | 19.8 | 4100 | 4100 | 4500 |
| Nine Mile | 18-20 | 16.9 | 15.7 | 22.5 | 18.4 | 1500 | 1300 | 1300 |
| North Slope | 18-20 | 19.3 | 20.4 | 19.7 | 19.8 | 2400 | 2200 | 2300 |
| Ogden | 18-20 | 23.0 | 22.8 | 20.0 | 22.0 | 3000 | 1900 | 1900 |
| Oquirrh-Stansbury | 15-17 | 15.9 | 23.7 | 25.8 | 21.8 | 2000 | 2000 | 2500 |
| Panguitch Lake | 18-20 | 20.4 | 17.8 | 22.6 | 20.3 | 1700 | 1700 | 2100 |
| Pine Valley | 18-20 | 16.1 | 19.4 | 22.6 | 19.4 | 1700 | 2300 | 3400 |
| San Juan, Abajo Mtns | 18-20 | 22.6 | 19.9 | 17.1 | 20.0 | 2250 | 2250 | 2250 |
| Southwest Desert | 18-20 | 15.6 | 21.3 | 21.5 | 19.5 | 325 | 325 | 475 |
| Thousand Lakes | 18-20 | 21.1 | 24.6 | 18.7 | 21.5 | 225 | 225 | 200 |
| Vernal/Bonanza | 15-17 | 16.9 | 20.4 | 16.1 | 17.8 | 1200 | 900 | 1000 |
| Wasatch Mtns, East | 18-20 | 20.8 | 25.8 | 25.0 | 23.9 | 4250 | 4250 | 5000 |
| Wasatch Mtns, West | 15-17 | 14.8 | 15.6 | 15.3 | 15.2 | 7800 | 7250 | 6275 |
| West Desert, Tintic | 15-17 | 12.5 | _ | _ | 12.5 | 800 | 800 | 800 |
| West Desert, West | 15-17 | 12.5 | _ | _ | 12.5 | 450 | 450 | 450 |
| Yellowstone | 18-20 | 18.4 | 20.7 | 18.6 | 19.3 | 1300 | 1100 | 1100 |
| Zion | 18-20 | 17.8 | 20.9 | 24.1 | 20.9 | 2325 | 2325 | 3300 |
| General Season ALL Units | - | 19.4 | 21.7 | 21.3 | 20.4 | 73075 | 64725 | 71525 |
| General Season Public Units | - | 18.5 | 21.1 | 21.2 | 19.8 | _ | _ | _ |



2024 PREMIUM LIMITED ENTRY BUCK DEER PERMIT RECOMMENDATIONS

| Antelope Island Premium | | | 2023 Permits | | | 2024 Permits | |
|-------------------------|-------------|-----|--------------|------------|-----|--------------|------------|
| Weapon | Hunt Number | Res | Non Res | 2023 Total | Res | Non Res | 2024 Total |
| Any Legal Weapon | DB1002 | 1 | 0 | 1 | 1 | 0 | 1 |
| | Grand Total | 1 | 0 | 1 | 1 | 0 | 1 |
| Henry Mtns Premium | | | 2023 Permits | | | 2024 Permits | |
| Weapon | Hunt Number | Res | Non Res | 2023 Total | Res | Non Res | 2024 Total |
| Any Legal Weapon | DB1003 | 25 | 3 | 28 | 25 | 3 | 28 |
| Archery | DB1000 | 9 | 1 | 10 | 9 | 1 | 10 |
| Multiseason | DB1007 | 1 | 0 | 1 | 1 | 0 | 1 |
| Muzzleloader | DB1005 | 9 | 1 | 10 | 9 | 1 | 10 |
| | Grand Total | 44 | 5 | 49 | 44 | 5 | 49 |
| Paunsaugunt Premium | | | 2023 Permits | | | 2024 Permits | |
| Weapon | Hunt Number | Res | Non Res | 2023 Total | Res | Non Res | 2024 Total |
| Any Legal Weapon | DB1004 | 69 | 8 | 77 | 69 | 8 | 77 |
| Archery | DB1001 | 24 | 3 | 27 | 24 | 3 | 27 |
| Multiseason | DB1008 | 4 | 0 | 4 | 4 | 0 | 4 |
| Muzzleloader | DB1006 | 24 | 3 | 27 | 24 | 3 | 27 |
| | Grand Total | 121 | 14 | 135 | 121 | 14 | 135 |
| Paunsaugunt Management | | | 2023 Permits | | | 2024 Permits | |
| Weapon | Hunt Number | Res | Non Res | 2023 Total | Res | Non Res | 2024 Total |
| Any Legal Weapon | DB1010 | 11 | 1 | 12 | 18 | 2 | 20 |
| Archery | DB1073 | 4 | 0 | 4 | 4 | 0 | 4 |
| Muzzleloader | DB1074 | 4 | 0 | 4 | 4 | 0 | 4 |
| | Grand Total | 19 | 1 | 20 | 26 | 2 | 28 |
| Paunsaugunt Cactus | | | 2023 Permits | | | 2024 Permits | |
| Weapon | Hunt Number | Res | Non Res | 2023 Total | Res | Non Res | 2024 Total |
| Any Legal Weapon | DB1058 | 27 | 3 | 30 | 27 | 3 | 30 |
| | Grand Total | 27 | 3 | 30 | 27 | 3 | 30 |
| | | | | | 1 | | |



Fillmore, Oak Creek LE

Muzzleloader

DB1029

Grand Total 44

2024 LIMITED ENTRY BUCK DEER PERMIT RECOMMENDATIONS (1 of 2)

| WILDLIFE RESOURCES | | | | | | | | |
|---|--|--|----------------------|--|---|-----------------------|--|---|
| Book Cliffs | | | | 2023 Permits | | | 2024 Permits | |
| Hunt Name | Weapon | Hunt Number | Res | Non Res | 2023 Total | Res | Non Res | 2024 Total |
| Book Cliffs | Archery | DB1011 | 36 | 4 | 40 | 40 | 4 | 44 |
| Book Cliffs | Multiseason | DB1044 | 5 | 1 | 6 | 6 | 1 | 7 |
| Book Cliffs | Muzzleloader | DB1025 | 36 | 4 | 40 | 40 | 4 | _ |
| Book Cliffs, North | Any Legal Weapon | DB1017 | 82 | 9 | 91 | 90 | 10 | 100 |
| Book Cliffs, South | Any Legal Weapon | DB1018 | 21 | 2 | 23 | 23 | 3 | 26 |
| | | Grand Total | 180 | 20 | 200 | 199 | 22 | _ |
| Cache, Crawford Mtn | | | | 2023 Permits | | | 2024 Permits | |
| Hunt Name | Weapon | Hunt Number | Res | Non Res | 2023 Total | Res | Non Res | 2024 Tota |
| Cache, Crawford Mtn | Muzzleloader | DB1026 | 9 | 1 | 10 | 7 | 1 | _ |
| odono, ordinord mar | Muzzieloadei | DB 1020 | 3 | ' | 10 | ' | ' | |
| Casho, Clamera III. | Muzzieloadei | Grand Total | 9 | 1 | 10 | 7 | 1 | |
| Diamond Mtn | MUZZIELOGUEI | | | | | 1 | | - |
| | Weapon | | | 1 2023 | | 1 | 1 2024 | 2024 |
| Diamond Mtn | | Grand Total Hunt | 9 | 1 2023 Permits | 10 | 7 | 2024 Permits | 2024 |
| Diamond Mtn Hunt Name | Weapon | Grand Total Hunt Number | 9 Res | 2023 Permits Non Res | 10 2023 Total | 7 | 2024 Permits Non Res | _ 2024 Tota |
| Diamond Mtn Hunt Name Diamond Mtn | Weapon Any Legal Weapon | Grand Total Hunt Number DB1023 | 9 Res | 2023 Permits Non Res | 10 2023 Total | 7 Res 61 | 2024 Permits Non Res | 2024 Tota |
| Diamond Mtn Hunt Name Diamond Mtn Diamond Mtn | Weapon Any Legal Weapon Archery | Hunt Number DB1023 DB1015 | 9 Res 54 | 2023 Permits Non Res 6 | 2023 Total 60 21 | 7 Res 61 22 | 2024 Permits Non Res 7 | 2024 Tota 68 |
| Diamond Mtn Hunt Name Diamond Mtn Diamond Mtn Diamond Mtn | Weapon Any Legal Weapon Archery Multiseason | Hunt Number DB1023 DB1015 DB1047 | 9 Res 54 19 3 | 1 2023 Permits Non Res 6 2 0 | 2023 Total 60 21 | 7 Res 61 22 4 | 2024 Permits Non Res 7 2 0 | 2024 Tota 68 |
| Diamond Mtn Hunt Name Diamond Mtn Diamond Mtn Diamond Mtn | Weapon Any Legal Weapon Archery Multiseason | Hunt Number DB1023 DB1015 DB1047 DB1038 | 9 Res 54 19 3 19 | 1 2023 Permits Non Res 6 2 0 2 | 2023 Total 60 21 3 | 7 Res 61 22 4 22 | 1 2024 Permits Non Res 7 2 0 2 | 2024 Tota 68 |
| Diamond Mtn Hunt Name Diamond Mtn Diamond Mtn Diamond Mtn Diamond Mtn | Weapon Any Legal Weapon Archery Multiseason | Hunt Number DB1023 DB1015 DB1047 DB1038 | 9 Res 54 19 3 19 | 1 2023 Permits Non Res 6 2 0 2 10 2 2023 | 2023 Total 60 21 3 | 7 Res 61 22 4 22 | 1 2024 Permits Non Res 7 2 0 2 11 2024 | 2024 Tota 68 |
| Diamond Mtn Hunt Name Diamond Mtn Diamond Mtn Diamond Mtn Diamond Mtn Fillmore, Oak Creek LE | Weapon Any Legal Weapon Archery Multiseason Muzzleloader | Hunt Number DB1023 DB1015 DB1047 DB1038 Grand Total | 9 Res 54 19 3 19 95 | 1 2023 Permits Non Res 6 2 0 2 10 2 Permits | 2023 Total 60 21 3 21 105 | Res 61 22 4 22 109 | 2024 Permits Non Res 7 2 0 2 11 2024 Permits | 2024 Tota 68 24 4 - |
| Diamond Mtn Hunt Name Diamond Mtn Diamond Mtn Diamond Mtn Diamond Mtn Fillmore, Oak Creek LE Hunt Name | Weapon Any Legal Weapon Archery Multiseason Muzzleloader Weapon | Hunt Number DB1023 DB1015 DB1047 DB1038 Grand Total Hunt Number | 9 Res 54 19 3 19 95 | 1 2023 Permits Non Res 6 2 0 2 10 2 2023 Permits Non Res | 2023 Total 60 21 3 21 105 | 7 Res 61 22 4 22 109 | 1 2024 Permits Non Res 7 2 0 2 11 2024 Permits Non Res | 2024 Tota 68 24 4 - - 2024 Tota |



2024 LIMITED ENTRY BUCK DEER PERMIT RECOMMENDATIONS (2 of 2)

| La Sal, Dolores Triangle | | | | 2023 Permits | | | 2024 Permits | |
|--------------------------|------------------|----------------|-----|-----------------|---------------|-----|-----------------|---------------|
| Hunt Name | Weapon | Hunt Number | Res | Non Res | 2023 Total | Res | Non Res | 2024 Total |
| La Sal, Dolores Triangle | Any Legal Weapon | DB1020 | 11 | 1 | 12 | 11 | 1 | 12 |
| La Sal, Dolores Triangle | Archery | DB1013 | 4 | 0 | 4 | 4 | 0 | 4 |
| La Sal, Dolores Triangle | Muzzleloader | DB1031 | 4 | 0 | 4 | 4 | 0 | 4 |
| | | Grand Total | 19 | 1 | 20 | 19 | 1 | 20 |

| San Juan, Elk Ridge | | | | 2023 Permits | | | 2024 Permits | |
|---------------------|------------------|----------------|-----|-----------------|---------------|-----|-----------------|---------------|
| Hunt Name | Weapon | Hunt Number | Res | Non Res | 2023 Total | Res | Non Res | 2024 Total |
| San Juan, Elk Ridge | Any Legal Weapon | DB1022 | 36 | 4 | 40 | 38 | 4 | 42 |
| San Juan, Elk Ridge | Archery | DB1014 | 13 | 1 | 14 | 13 | 2 | 15 |
| San Juan, Elk Ridge | Multiseason | DB1046 | 2 | 0 | 2 | 2 | 0 | 2 |
| San Juan, Elk Ridge | Muzzleloader | DB1037 | 13 | 1 | 14 | 13 | 2 | 15 |
| | | Grand Total | 64 | 6 | 70 | 66 | 8 | 74 |

| West Desert, Vernon | | | | 2023 Permits | | | 2024 Permits | |
|---------------------|------------------|----------------|-----|-----------------|---------------|-----|-----------------|---------------|
| Hunt Name | Weapon | Hunt Number | Res | Non Res | 2023 Total | Res | Non Res | 2024 Total |
| West Desert, Vernon | Any Legal Weapon | DB1024 | 108 | 12 | 120 | 108 | 12 | 120 |
| West Desert, Vernon | Archery | DB1016 | 38 | 4 | 42 | 38 | 4 | 42 |
| West Desert, Vernon | Multiseason | DB1048 | 5 | 1 | 6 | 5 | 1 | 6 |
| West Desert, Vernon | Muzzleloader | DB1042 | 38 | 4 | 42 | 38 | 4 | 42 |
| | | Grand Total | 189 | 21 | 210 | 189 | 21 | 210 |

| HAMSS | | | 2023 Permits | 6 | | 2024 Permits | |
|--------------------------|-------------|-----|--------------|------------|-----|--------------|------------|
| Hunt Name | Hunt Number | Res | Non Res | 2023 Total | Res | Non Res | 2024 Total |
| Book Cliffs, Floy Canyon | DB1090 | 4 | 1 | 5 | 4 | 1 | 5 |
| East Canyon | DB1105 | 4 | 1 | 5 | 4 | 1 | 5 |
| Kaiparowits HAMSS | DB1091 | 4 | 1 | 5 | 4 | 1 | 5 |
| | Grand Total | 12 | 3 | 15 | 12 | 3 | 15 |



2024 LIMITED ENTRY ON GENERAL SEASON BUCK DEER PERMIT RECOMMENDATIONS

| Hunt Name Weapon Hunt Number Res Non Res 2023 Total Res Beaver Muzzleloader DB1059 4 1 5 7 Boulder/Kaiparowits Muzzleloader DB1077 18 2 20 21 Box Elder Muzzleloader DB1077 18 2 20 21 Cache Muzzleloader DB1008 5 1 6 5 Chalk Creek Muzzleloader DB1100 12 1 13 9 East Canyon Muzzleloader DB1001 10 1 11 7 Fillmore Muzzleloader DB1028 8 1 9 10 Fishlake Muzzleloader DB1030 10 1 11 5 7 Kamas Muzzleloader DB1030 10 1 11 5 1 La Sal, La Sal Mins Muzzleloader DB1032 4 1 5 5 Morro | Non Res 1 1 2 1 1 1 1 1 1 1 1 1 1 1 1 0 | 2024 Total 8 10 23 6 10 8 11 8 6 7 40 6 7 |
|--|--|---|
| Boulder/Kaiparowits Muzzleloader DB1084 6 1 7 9 Box Elder Muzzleloader DB1077 18 2 20 21 Cache Muzzleloader DB1078 5 1 6 5 Chalk Creek Muzzleloader DB1100 12 1 13 9 East Canyon Muzzleloader DB1028 8 1 9 10 Fillmore Muzzleloader DB1028 8 1 9 10 Fishlake Muzzleloader DB1055 4 1 5 7 Kamas Muzzleloader DB1030 10 1 111 5 La Sal, La Sal Mtns Muzzleloader DB1081 6 1 7 6 Manti/San Rafael Muzzleloader DB1079 37 4 41 36 Morgan-South Rich Muzzleloader DB1032 4 1 5 5 Mt Dutton Muzzleloader | 1 2 1 1 1 1 1 1 1 1 1 1 1 1 1 1 1 1 1 1 | 10 23 6 10 8 11 8 6 7 40 6 |
| Box Elder Muzzleloader DB1077 18 2 20 21 Cache Muzzleloader DB1078 5 1 6 5 Chalk Creek Muzzleloader DB1100 12 1 13 9 East Canyon Muzzleloader DB1010 10 1 111 7 Fillmore Muzzleloader DB1028 8 1 9 10 Fishlake Muzzleloader DB1055 4 1 5 7 Kamas Muzzleloader DB1030 10 1 11 5 La Sal, La Sal Mtns Muzzleloader DB1031 6 1 7 6 Manti/San Rafael Muzzleloader DB1079 37 4 41 36 Morroe Muzzleloader DB1032 4 1 5 5 Morgan-South Rich Muzzleloader DB1053 4 1 5 4 Myton Muzzleloader DB10 | 2 1 1 1 1 1 1 4 1 1 | 23 6 10 8 11 8 6 7 40 6 |
| Cache Muzzleloader DB1078 5 1 6 5 Chalk Creek Muzzleloader DB1100 12 1 13 9 East Canyon Muzzleloader DB1011 10 1 11 7 Fillmore Muzzleloader DB1028 8 1 9 10 Fishlake Muzzleloader DB1055 4 1 5 7 Kamas Muzzleloader DB1030 10 1 11 5 7 Kamas Muzzleloader DB1081 6 1 7 6 Manti/San Rafael Muzzleloader DB1079 37 4 41 36 Morroe Muzzleloader DB1032 4 1 5 5 Morgan-South Rich Muzzleloader DB1033 8 1 9 6 Mt Dutton Muzzleloader DB1053 4 1 5 4 Myton Muzzleloader DB1 | 1 1 1 1 1 1 1 1 1 1 1 1 1 1 1 1 1 1 1 | 6 10 8 11 8 6 7 40 6 |
| Chalk Creek Muzzleloader DB1100 12 1 13 9 East Canyon Muzzleloader DB1101 10 1 11 7 Fillmore Muzzleloader DB1028 8 1 9 10 Fishlake Muzzleloader DB1055 4 1 5 7 Kamas Muzzleloader DB1030 10 1 11 5 La Sal, La Sal Mtns Muzzleloader DB1081 6 1 7 6 Manti/San Rafael Muzzleloader DB1079 37 4 41 36 Monroe Muzzleloader DB1032 4 1 5 5 Morgan-South Rich Muzzleloader DB1033 8 1 9 6 Mt Dutton Muzzleloader DB1053 4 1 5 4 Myton Muzzleloader DB1080 21 2 23 21 Nebo Muzzleloader DB1080 | 1 1 1 1 1 1 4 1 1 | 10 8 11 8 6 7 40 6 |
| East Canyon Muzzleloader DB101 10 1 11 7 Fillmore Muzzleloader DB1028 8 1 9 10 Fishlake Muzzleloader DB1055 4 1 5 7 Kamas Muzzleloader DB1030 10 1 11 5 La Sal, La Sal Mtns Muzzleloader DB1081 6 1 7 6 Manti/San Rafael Muzzleloader DB1079 37 4 41 36 Monroe Muzzleloader DB1032 4 1 5 5 Morgan-South Rich Muzzleloader DB1032 4 1 5 5 Moth Dutton Muzzleloader DB1033 8 1 9 6 Mt Dutton Muzzleloader DB1053 4 1 5 4 Myton Muzzleloader DB1053 4 1 5 4 Myton Muzzleloader DB1094 30 0 30 20 Nebo Muzzleloader DB1080 21 2 23 21 Nine Mile Muzzleloader DB1033 6 1 7 6 North Slope Muzzleloader DB1065 9 1 10 11 Ogden Muzzleloader DB1054 11 1 12 8 Oquirrh-Stansbury Muzzleloader DB1082 12 1 13 12 Panguitch Lake Muzzleloader DB1083 4 1 5 7 Pine Valley Muzzleloader DB1083 4 1 5 7 | 1 1 1 1 1 4 1 1 1 1 | 8 11 8 6 7 40 6 7 |
| Fillmore Muzzleloader DB1028 8 1 9 10 Fishlake Muzzleloader DB1055 4 1 5 7 Kamas Muzzleloader DB1030 10 1 11 5 La Sal, La Sal Mtns Muzzleloader DB1081 6 1 7 6 Manti/San Rafael Muzzleloader DB1079 37 4 41 36 Monroe Muzzleloader DB1032 4 1 5 5 Morgan-South Rich Muzzleloader DB1103 8 1 9 6 Mt Dutton Muzzleloader DB1063 4 1 5 4 Myton Muzzleloader DB1063 4 1 5 4 Myton Muzzleloader DB1094 30 0 30 20 Nebo Muzzleloader DB1080 21 2 23 21 Nine Mile Muzzleloader DB1080 21 2 23 21 Nine Mile Muzzleloader DB1065 9 1 10 11 Ogden Muzzleloader DB1065 9 1 10 11 Ogden Muzzleloader DB1065 1 1 7 6 Oquirrh-Stansbury Muzzleloader DB1082 12 1 13 12 Panguitch Lake Muzzleloader DB1083 4 1 5 7 | 1 1 1 1 4 1 1 | 11 8 6 7 40 6 7 |
| Fishlake Muzzleloader DB1055 4 1 5 7 Kamas Muzzleloader DB1030 10 1 11 5 La Sal, La Sal Mtns Muzzleloader DB1081 6 1 7 6 Manti/San Rafael Muzzleloader DB1079 37 4 41 36 Monroe Muzzleloader DB1032 4 1 5 5 Morgan-South Rich Muzzleloader DB1033 8 1 9 6 Mt Dutton Muzzleloader DB1053 4 1 5 4 Myton Muzzleloader DB1094 30 0 30 20 Nebo Muzzleloader DB1080 21 2 23 21 Nine Mile Muzzleloader DB1033 6 1 7 6 North Slope Muzzleloader DB1065 9 1 10 11 Ogden Muzzleloader DB1082 | 1 1 1 4 1 1 | 8 6 7 40 6 7 |
| Kamas Muzzleloader DB1030 10 1 11 5 La Sal, La Sal Mtns Muzzleloader DB1081 6 1 7 6 Manti/San Rafael Muzzleloader DB1079 37 4 41 36 Monroe Muzzleloader DB1032 4 1 5 5 Morgan-South Rich Muzzleloader DB1033 8 1 9 6 Mt Dutton Muzzleloader DB1093 4 1 5 4 Myton Muzzleloader DB1094 30 0 30 20 Nebo Muzzleloader DB1080 21 2 23 21 Nine Mile Muzzleloader DB1083 6 1 7 6 North Slope Muzzleloader DB1085 9 1 10 11 Ogden Muzzleloader DB1084 11 1 12 8 Oquirrh-Stansbury Muzzleloader | 1 1 4 1 1 | 6 7 40 6 7 |
| La Sal, La Sal Mtns Muzzleloader DB1081 6 1 7 6 Manti/San Rafael Muzzleloader DB1079 37 4 41 36 Monroe Muzzleloader DB1032 4 1 5 5 Morgan-South Rich Muzzleloader DB1033 8 1 9 6 Mt Dutton Muzzleloader DB1053 4 1 5 4 Myton Muzzleloader DB1094 30 0 30 20 Nebo Muzzleloader DB1080 21 2 23 21 Nine Mile Muzzleloader DB1033 6 1 7 6 North Slope Muzzleloader DB1065 9 1 10 11 Ogden Muzzleloader DB1082 12 1 13 12 Panguitch Lake Muzzleloader DB1083 4 1 5 7 Pine Valley Muzzleloader <t< td=""><td>1 4 1 1</td><td>7 40 6 7</td></t<> | 1 4 1 1 | 7 40 6 7 |
| Manti/San Rafael Muzzleloader DB1079 37 4 41 36 Monroe Muzzleloader DB1032 4 1 5 5 Morgan-South Rich Muzzleloader DB1103 8 1 9 6 Mt Dutton Muzzleloader DB1053 4 1 5 4 Myton Muzzleloader DB1094 30 0 30 20 Nebo Muzzleloader DB1080 21 2 23 21 Nine Mile Muzzleloader DB1033 6 1 7 6 North Slope Muzzleloader DB1065 9 1 10 11 Ogden Muzzleloader DB1054 11 1 12 8 Oquirrh-Stansbury Muzzleloader DB1082 12 1 13 12 Panguitch Lake Muzzleloader DB1083 4 1 5 7 Pine Vallley Muzzleloader < | 4 1 1 1 | 40 6 7 |
| Monroe Muzzleloader DB1032 4 1 5 5 Morgan-South Rich Muzzleloader DB1103 8 1 9 6 Mt Dutton Muzzleloader DB1053 4 1 5 4 Myton Muzzleloader DB1094 30 0 30 20 Nebo Muzzleloader DB1080 21 2 23 21 Nine Mile Muzzleloader DB1033 6 1 7 6 North Slope Muzzleloader DB1065 9 1 10 11 Ogden Muzzleloader DB1054 11 1 12 8 Oquirrh-Stansbury Muzzleloader DB1082 12 1 13 12 Panguitch Lake Muzzleloader DB1083 4 1 5 7 Pine Valley Muzzleloader DB1034 13 1 14 15 | 1 1 1 | 6 7 |
| Morgan-South Rich Muzzleloader DB1103 8 1 9 6 Mt Dutton Muzzleloader DB1053 4 1 5 4 Myton Muzzleloader DB1094 30 0 30 20 Nebo Muzzleloader DB1080 21 2 23 21 Nine Mile Muzzleloader DB1033 6 1 7 6 North Slope Muzzleloader DB1065 9 1 10 11 Ogden Muzzleloader DB1054 11 1 12 8 Oquirrh-Stansbury Muzzleloader DB1082 12 1 13 12 Panguitch Lake Muzzleloader DB1083 4 1 5 7 Pine Valley Muzzleloader DB1034 13 1 14 15 | 1 | 7 |
| Mt Dutton Muzzleloader DB1053 4 1 5 4 Myton Muzzleloader DB1094 30 0 30 20 Nebo Muzzleloader DB1080 21 2 23 21 Nine Mile Muzzleloader DB1033 6 1 7 6 North Slope Muzzleloader DB1065 9 1 10 11 Ogden Muzzleloader DB1054 11 1 12 8 Oquirrh-Stansbury Muzzleloader DB1082 12 1 13 12 Panguitch Lake Muzzleloader DB1083 4 1 5 7 Pine Valley Muzzleloader DB1034 13 1 14 15 | 1 | |
| Myton Muzzleloader DB1094 30 0 30 20 Nebo Muzzleloader DB1080 21 2 23 21 Nine Mile Muzzleloader DB1033 6 1 7 6 North Slope Muzzleloader DB1065 9 1 10 11 Ogden Muzzleloader DB1054 11 1 12 8 Oquirrh-Stansbury Muzzleloader DB1082 12 1 13 12 Panguitch Lake Muzzleloader DB1083 4 1 5 7 Pine Valley Muzzleloader DB1034 13 1 14 15 | | 5 |
| Nebo Muzzleloader DB1080 21 2 23 21 Nine Mile Muzzleloader DB1033 6 1 7 6 North Slope Muzzleloader DB1065 9 1 10 11 Ogden Muzzleloader DB1054 11 1 12 8 Oquirrh-Stansbury Muzzleloader DB1082 12 1 13 12 Panguitch Lake Muzzleloader DB1083 4 1 5 7 Pine Valley Muzzleloader DB1034 13 1 14 15 | 0 | |
| Nine Mile Muzzleloader DB1033 6 1 7 6 North Slope Muzzleloader DB1065 9 1 10 11 Ogden Muzzleloader DB1054 11 1 12 8 Oquirrh-Stansbury Muzzleloader DB1082 12 1 13 12 Panguitch Lake Muzzleloader DB1083 4 1 5 7 Pine Valley Muzzleloader DB1034 13 1 14 15 | | 20 |
| North Slope Muzzleloader DB1065 9 1 10 11 Ogden Muzzleloader DB1054 11 1 12 8 Oquirrh-Stansbury Muzzleloader DB1082 12 1 13 12 Panguitch Lake Muzzleloader DB1083 4 1 5 7 Pine Valley Muzzleloader DB1034 13 1 14 15 | 2 | 23 |
| Ogden Muzzleloader DB1054 11 1 12 8 Oquirrh-Stansbury Muzzleloader DB1082 12 1 13 12 Panguitch Lake Muzzleloader DB1083 4 1 5 7 Pine Valley Muzzleloader DB1034 13 1 14 15 | 1 | 7 |
| Oquirrh-Stansbury Muzzleloader DB1082 12 1 13 12 Panguitch Lake Muzzleloader DB1083 4 1 5 7 Pine Valley Muzzleloader DB1034 13 1 14 15 | 1 | 12 |
| Panguitch Lake Muzzleloader DB1083 4 1 5 7 Pine Valley Muzzleloader DB1034 13 1 14 15 | 1 | 9 |
| Pine Valley Muzzleloader DB1034 13 1 14 15 | 1 | 13 |
| · | 1 | 8 |
| San Juan Abaio Mtns Muzzleloader DB1085 10 1 11 10 | 2 | 17 |
| The state of the s | 1 | 11 |
| Southwest Desert Muzzleloader DB1040 4 1 5 4 | 1 | 5 |
| Thousand Lakes Muzzleloader DB1036 4 1 5 4 | 1 | 5 |
| Vernal/Bonanza Muzzleloader DB1086 4 1 5 4 | 1 | 5 |
| Wasatch Mtns, East Muzzleloader DB1041 19 2 21 22 | 3 | 25 |
| Wasatch Mtns, West Muzzleloader DB1087 35 4 39 28 | 3 | 31 |
| West Desert, Tintic Muzzleloader DB1088 4 1 5 4 | 1 | 5 |
| West Desert, West Muzzleloader DB1089 4 1 5 4 | 1 | 5 |
| Yellowstone Muzzleloader DB1039 5 1 6 5 | 1 | 6 |
| Zion Muzzleloader DB1043 13 2 15 15 | 2 | 17 |
| Grand Total 344 41 385 337 | 42 | 379 |



State of Utah

DEPARTMENT OF NATURAL RESOURCES

JOEL FERRY
Executive Director

Division of Wildlife Resources

J. SHIRLEY

MEMORANDUM

Date: March 28, 2024

To: Wildlife Board and Regional Advisory Council Members From: Rusty Robinson, Once-in-a-lifetime Species Coordinator

Subject: Once-in-a-lifetime Permit Recommendations

Big game permit recommendations are reviewed annually. Recommendations are traditionally presented during the April RAC and Board cycle. The attached tables summarize the Utah Division of Wildlife Resources' recommended permit allocations for the 2024 bighorn, bison, mountain goat, and moose hunts. We've made these recommendations after evaluating 2023 harvest information, census data, and harvest age data.

The 2024 permit recommendations will help us achieve or maintain the objectives detailed in Utah's species specific statewide management plans. For specific information about how different species are managed, please refer to visit https://wildlife.utah.gov/biggame, scroll down the page (to "Statewide big game management plans") to find the Utah Statewide Management Plans for each species.

Permit Recommendation Overview:

1) Bighorn Sheep

We recommend permits based on the number of rams counted on the most recent aerial census; 12-25% of total counted rams or 30-60% of rams 6 years of age or older. We are recommending a statewide total of 76 desert bighorn sheep permits (1 permit increase). We are recommending a statewide total of 57 Rocky Mountain bighorn sheep permits (5 permit increase).

2) Bison

We recommend permit numbers based on the herd population objective and bull:cow ratio. We are recommending a statewide total of 94 total bison permits (83 permit decrease).

3) Mountain Goat

We recommend permit numbers based on 5-25% of the counted adult population on the most recent aerial census. We are recommending a statewide total of 95 mountain goat permits (1 permit increase).

4) Moose

We recommend permit numbers based on an average age of bulls harvested between 3.75 and 4.25 years old. We are recommending a statewide total of 101 moose permits (1 permit decrease).



2024 RECOMMENDED ONCE-IN-A-LIFETIME BULL MOOSE PERMITS

| OIAL Bull Moose Hunts | | | | 2023 Permits | | | 2024 Permits | |
|---|------------------|-------------|-----|-----------------|---------------|-----|-----------------|---------------|
| Hunt Name | Weapon | Hunt Number | Res | Non Res | 2023 Total | Res | Non Res | 2024 Total |
| Cache | Any Legal Weapon | MB6000 | 12 | 1 | 13 | 13 | 2 | 15 |
| Chalk Creek | Any Legal Weapon | MB6001 | 2 | 0 | 2 | 3 | 0 | 3 |
| Diamond Mtn/Vernal | Any Legal Weapon | MB6009 | 2 | 0 | 2 | 2 | 0 | 2 |
| East Canyon | Any Legal Weapon | MB6002 | 4 | 0 | 4 | 4 | 0 | 4 |
| East Canyon, Morgan-Summit | Any Legal Weapon | MB6003 | 3 | 0 | 3 | 3 | 0 | 3 |
| Kamas | Any Legal Weapon | MB6004 | 4 | 0 | 4 | 4 | 0 | 4 |
| Morgan-South Rich | Any Legal Weapon | MB6005 | 4 | 1 | 5 | 4 | 1 | 5 |
| North Slope, Summit | Any Legal Weapon | MB6006 | 17 | 2 | 19 | 20 | 2 | 22 |
| North Slope, Three Corners/West Daggett | Any Legal Weapon | MB6007 | 7 | 1 | 8 | 8 | 1 | 9 |
| Ogden | Any Legal Weapon | MB6008 | 8 | 1 | 9 | 7 | 1 | 8 |
| Wasatch Mtns/Central Mtns | Any Legal Weapon | MB6011 | 26 | 3 | 29 | 20 | 2 | 22 |
| Yellowstone | Any Legal Weapon | MB6010 | 4 | 0 | 4 | 4 | 0 | 4 |
| | | Grand Total | 93 | 9 | 102 | 92 | 9 | 101 |



2024 MOOSE AVERAGE AGES AND OBJECTIVES

| Unit Name | Objective | 2021 | 2022 | 2023 | 3 Year Avg |
|---|-------------|------|------|------|------------|
| Cache | 3.75 - 4.75 | 5.1 | 4.5 | 5.7 | 5.1 |
| Chalk Creek | 3.75 - 4.75 | 3.5 | 4.2 | 4.8 | 4.2 |
| Diamond Mtn/Vernal | 3.75 - 4.75 | 5.0 | 2.0 | 4.0 | 3.7 |
| East Canyon | 3.75 - 4.75 | 3.6 | 4.2 | 3.6 | 3.8 |
| Kamas | 3.75 - 4.75 | 6.0 | 3.5 | 4.5 | 4.7 |
| Morgan-South Rich | 3.75 - 4.75 | 3.8 | 5.5 | 4.6 | 4.6 |
| North Slope, Summit | 3.75 - 4.75 | 6.3 | 5.7 | 6.2 | 6.1 |
| North Slope, Three Corners/West Daggett | 3.75 - 4.75 | 4.4 | 4.2 | 4.9 | 4.5 |
| Ogden | 3.75 - 4.75 | 4.2 | 5.0 | 4.2 | 4.5 |
| Wasatch Mtns/Central Mtns | 3.75 - 4.75 | 3.5 | 3.4 | 3.5 | 3.5 |
| Yellowstone | 3.75 - 4.75 | 3.0 | 3.5 | 4.7 | 3.7 |



2024 RECOMMENDED ONCE-IN-A-LIFETIME MOUNTAIN GOAT PERMITS

| OIAL Mountain Goat Hunts | | | | 2023 Permits | | | 2024 Permits | |
|------------------------------|------------------|-------------|-----|-----------------|---------------|-----|-----------------|---------------|
| Hunt Name | Weapon | Hunt Number | Res | Non Res | 2023 Total | Res | Non Res | 2024 Total |
| Beaver | Any Legal Weapon | GO6800 | 7 | 2 | 9 | 7 | 2 | 9 |
| Beaver | Any Legal Weapon | GO6801 | 9 | 0 | 9 | 9 | 0 | 9 |
| Beaver | Archery | GO6822 | 2 | 0 | 2 | 2 | 0 | 2 |
| High Uintas Central | Any Legal Weapon | GO6805 | 7 | 1 | 8 | 3 | 1 | 4 |
| High Uintas East | Any Legal Weapon | GO6806 | 2 | 1 | 3 | 1 | 1 | 2 |
| High Uintas Kamas | Any Legal Weapon | GO6804 | 2 | 0 | 2 | 1 | 0 | 1 |
| High Uintas Leidy Peak | Any Legal Weapon | GO6807 | 2 | 0 | 2 | 1 | 0 | 1 |
| High Uintas West | Any Legal Weapon | GO6808 | 14 | 2 | 16 | 8 | 1 | 9 |
| La Sal, La Sal Mtns | Any Legal Weapon | GO6817 | 8 | 1 | 9 | 10 | 1 | 11 |
| Mt Dutton | Any Legal Weapon | GO6814 | 2 | 0 | 2 | 2 | 0 | 2 |
| Nebo | Any Legal Weapon | GO6803 | 9 | 1 | 10 | 12 | 1 | 13 |
| Nebo | Archery | GO6821 | 7 | 1 | 8 | 10 | 1 | 11 |
| Ogden, Willard Peak | Any Legal Weapon | GO6810 | 1 | 0 | 1 | 1 | 0 | 1 |
| Wasatch Mtns, Box Elder Peak | Any Legal Weapon | GO6818 | 2 | 0 | 2 | 3 | 0 | 3 |
| Wasatch Mtns, Lone Peak | Any Legal Weapon | GO6819 | 3 | 0 | 3 | 2 | 0 | 2 |
| Wasatch Mtns, Provo Peak | Any Legal Weapon | GO6813 | 3 | 0 | 3 | 5 | 0 | 5 |
| Wasatch Mtns, Timpanogos | Any Legal Weapon | GO6820 | 5 | 0 | 5 | 10 | 0 | 10 |
| | | Grand Total | 85 | 9 | 94 | 87 | 8 | 95 |



| OIAL Bison Hunts | | | | | 2023 Permits | | | 2024 Permits | |
|------------------|------------------|-------------|-----------------|-----|-----------------|---------------|-----|-----------------|---------------|
| Hunt Name | Weapon | Hunt Number | Sex Type | Res | Non Res | 2023 Total | Res | Non Res | 2024 Total |
| Antelope Island | Any Legal Weapon | BI6500 | Hunter's Choice | 2 | 0 | 2 | 2 | 0 | 2 |
| | | | Grand Total | 2 | 0 | 2 | 2 | 0 | 2 |

| OIAL Bison Hunts | | | | | 2023 Permits | | | 2024 Permits | |
|---------------------------|------------------|-------------|-----------------|-----|-----------------|---------------|-----|-----------------|---------------|
| Hunt Name | Weapon | Hunt Number | Sex Type | Res | Non Res | 2023 Total | Res | Non Res | 2024 Total |
| Book Cliffs, Bitter Creek | Any Legal Weapon | BI6536 | Female Only | 4 | 1 | 5 | 2 | 1 | 3 |
| Book Cliffs, Bitter Creek | Any Legal Weapon | BI6534 | Hunter's Choice | 4 | 1 | 5 | 4 | 1 | 5 |
| Book Cliffs, Bitter Creek | Any Legal Weapon | BI6535 | Hunter's Choice | 4 | 1 | 5 | 2 | 1 | 3 |
| Book Cliffs, Bitter Creek | Archery | BI6532 | Hunter's Choice | 4 | 1 | 5 | 4 | 1 | 5 |
| | | | Grand Total | 16 | 4 | 20 | 12 | 4 | 16 |

| OIAL Bison Hunts | | | | | 2023 Permits | | | 2024 Permits | |
|---------------------------------|------------------|-------------|-----------------|-----|-----------------|---------------|-----|-----------------|---------------|
| Hunt Name | Weapon | Hunt Number | Sex Type | Res | Non Res | 2023 Total | Res | Non Res | 2024 Total |
| Book Cliffs, Little Creek/South | Any Legal Weapon | BI6529 | Female Only | 13 | 2 | 15 | 4 | 1 | 5 |
| Book Cliffs, Little Creek/South | Any Legal Weapon | BI6530 | Hunter's Choice | 16 | 2 | 18 | 4 | 1 | 5 |
| Book Cliffs, Little Creek/South | Any Legal Weapon | BI6531 | Hunter's Choice | 9 | 1 | 10 | 4 | 1 | 5 |
| Book Cliffs, Little Creek/South | Any Legal Weapon | BI6537 | Hunter's Choice | 4 | 1 | 5 | 9 | 1 | 10 |
| Book Cliffs, Little Creek/South | Archery | BI6528 | Hunter's Choice | 9 | 1 | 10 | 4 | 1 | 5 |
| Book Cliffs, Little Creek/South | Muzzleloader | BI6533 | Female Only | 13 | 2 | 15 | _ | _ | - |
| | | | Grand Total | 64 | 9 | 73 | 25 | 5 | 30 |

| OIAL Bison Hunts | | | | | 2023 Permits | | | 2024 Permits | 2024 Total |
|------------------|------------------|-------------|-----------------|-----|-----------------|---------------|-----|-----------------|---------------|
| Hunt Name | Weapon | Hunt Number | Sex Type | Res | Non Res | 2023 Total | Res | 4 2 6 1 | |
| Henry Mtns | Any Legal Weapon | BI6505 | Female Only | 21 | 2 | 23 | 4 | 2 | 6 |
| Henry Mtns | Any Legal Weapon | BI6506 | Female Only | 21 | 2 | 23 | 6 | 1 | 7 |
| Henry Mtns | Any Legal Weapon | BI6503 | Hunter's Choice | 10 | 2 | 12 | 10 | 1 | 11 |
| Henry Mtns | Any Legal Weapon | BI6504 | Hunter's Choice | 9 | 1 | 10 | 9 | 1 | 10 |
| Henry Mtns | Any Legal Weapon | BI6516 | Hunter's Choice | 8 | 1 | 9 | 6 | 1 | 7 |
| Henry Mtns | Archery | BI6509 | Hunter's Choice | 4 | 1 | 5 | 4 | 1 | 5 |
| | | | Grand Total | 73 | 9 | 82 | 39 | 7 | 46 |



2024 RECOMMENDED ONCE-IN-A-LIFETIME DESERT BIGHORN SHEEP PERMITS

| | | | | 2023 Permits | | | 2024 Permits | |
|----------------------------|------------------|-------------|-----|-----------------|---------------|-----|-----------------|---------------|
| Hunt Name | Weapon | Hunt Number | Res | Non Res | 2023 Total | Res | Non Res | 2024 Total |
| Henry Mtns | Any Legal Weapon | DS6600 | 2 | 0 | 2 | 2 | 0 | 2 |
| Kaiparowits, East | Any Legal Weapon | DS6601 | 8 | 1 | 9 | 8 | 1 | 9 |
| Kaiparowits, Escalante | Any Legal Weapon | DS6602 | 7 | 1 | 8 | 7 | 1 | 8 |
| Kaiparowits, West | Any Legal Weapon | DS6603 | 4 | 1 | 5 | 5 | 1 | 6 |
| La Sal, Potash/South Cisco | Any Legal Weapon | DS6604 | 4 | 0 | 4 | 6 | 0 | 6 |
| Mineral Mtns | Any Legal Weapon | DS6625 | - | - | - | 2 | 0 | 2 |
| Pine Valley, Beaver Dam | Any Legal Weapon | DS6621 | 6 | 0 | 6 | 6 | 0 | 6 |
| Pine Valley, Virgin River | Any Legal Weapon | DS6620 | 2 | 0 | 2 | 2 | 0 | 2 |
| San Juan, Lockhart | Any Legal Weapon | DS6606 | 3 | 0 | 3 | 2 | 0 | 2 |
| San Juan, North | Any Legal Weapon | DS6622 | 3 | 0 | 3 | 3 | 0 | 3 |
| San Juan, San Juan River | Any Legal Weapon | DS6623 | 1 | 0 | 1 | 1 | 0 | 1 |
| San Juan, South | Any Legal Weapon | DS6607 | 2 | 0 | 2 | 2 | 0 | 2 |
| San Rafael, Dirty Devil | Any Legal Weapon | DS6608 | 9 | 1 | 10 | 6 | 1 | 7 |
| San Rafael, Dirty Devil | Archery | DS6624 | 2 | 0 | 2 | 2 | 0 | 2 |
| San Rafael, North | Any Legal Weapon | DS6609 | 4 | 0 | 4 | 4 | 0 | 4 |
| San Rafael, South | Any Legal Weapon | DS6610 | 11 | 1 | 12 | 11 | 1 | 12 |
| Zion | Any Legal Weapon | DS6611 | 2 | 0 | 2 | 2 | 0 | 2 |
| | | Grand Total | 70 | 5 | 75 | 71 | 5 | 76 |



2024 RECOMMENDED ONCE-IN-A-LIFETIME ROCKY MOUNTAIN BIGHORN SHEEP PERMITS

| | | | | 2023 Permits | | | 2024 Permits | |
|----------------------------------|------------------|-------------|-----|-----------------|---------------|-----|-----------------|---------------|
| Hunt Name | Weapon | Hunt Number | Res | Non Res | 2023 Total | Res | Non Res | 2024 Total |
| Book Cliffs, South | Any Legal Weapon | RS6701 | 4 | 1 | 5 | 5 | 1 | 6 |
| Box Elder, Newfoundland Mtn | Any Legal Weapon | RS6703 | 5 | 1 | 6 | 5 | 1 | 6 |
| Box Elder, Newfoundland Mtn | Any Legal Weapon | RS6704 | 5 | 1 | 6 | 5 | 1 | 6 |
| Box Elder, Newfoundland Mtn | Archery | RS6722 | 3 | 0 | 3 | 3 | 0 | 3 |
| Fillmore, Oak Creek | Any Legal Weapon | RS6720 | 4 | 0 | 4 | 4 | 0 | 4 |
| Fillmore, Oak Creek | Any Legal Weapon | RS6726 | 4 | 1 | 5 | 4 | 1 | 5 |
| Fillmore, Oak Creek | Archery | RS6727 | 2 | 0 | 2 | 2 | 0 | 2 |
| Nebo | Any Legal Weapon | RS6725 | 2 | 0 | 2 | 2 | 0 | 2 |
| Nine Mile, Gray Canyon | Any Legal Weapon | RS6712 | 5 | 0 | 5 | 6 | 0 | 6 |
| Nine Mile, Jack Creek | Any Legal Weapon | RS6713 | 2 | 0 | 2 | 4 | 0 | 4 |
| North Slope, Summit/West Daggett | Any Legal Weapon | RS6709 | 3 | 0 | 3 | 3 | 0 | 3 |
| North Slope, Three Corners | Any Legal Weapon | RS6708 | 2 | 0 | 2 | 2 | 0 | 2 |
| Oquirrh-Stansbury, West | Any Legal Weapon | RS6721 | 4 | 0 | 4 | 4 | 0 | 4 |
| Wasatch Mtns, West | Any Legal Weapon | RS6724 | 3 | 0 | 3 | 4 | 0 | 4 |
| | | Grand Total | 48 | 4 | 52 | 53 | 4 | 57 |



State of Utah

DEPARTMENT OF NATURAL RESOURCES

JOEL FERRY
Executive Director

Division of Wildlife Resources

J. SHIRLEY
Division Director

MEMORANDUM

TO: Utah Wildlife Board / Regional Advisory Councils

FROM: Dax Mangus, Big Game Coordinator

DATE: March 27, 2024

SUBJECT: Overview of 2024 bull elk permit recommendations

The Utah Division of Wildlife Resources makes the following 2024 bull elk permit recommendations after evaluating 2023 harvest information and conducting post-hunt assessments of herd composition.

The proposed 2024 bull elk permits will help us achieve or maintain the objectives detailed in the Utah Statewide Elk Management Plan. Utah manages to three different age objectives for harvested bulls on traditional limited-entry units. Those age objectives are 5.5-6.0 years, 6.0-6.5 years and 6.5-7.0 years. Utah also has several limited-entry units managed for a month-long September archery season and a later handgun, archery, muzzleloader, shotgun, straight-walled rifle (HAMSS) season. The HAMSS season runs from late October to mid-November.

Below is a summary of the **2024 bull elk permit recommendations**:

- 1) General-season elk permits (approved in the statewide plan)
 - a. 15,000 spike bull elk permits, with up to 4,500 of these being issued as multi-season permits
 - b. 15,000 any bull permits (early any weapon and muzzleloader)
 - c. Unlimited any bull (late any weapon)
 - d. Unlimited general-season youth elk permits
 - e. Unlimited archery elk permits
- 2) The DWR recommends no change to the draw-only youth any bull/hunter's choice elk permits (750 permits). Permit numbers for this youth hunt were increased to 750 by the Utah Wildlife Board in 2023 and had previously been set at 500 permits.
- We recommend 3,179 traditional limited-entry permits for 2024. This is an increase of 45 permits from the 3,134 permits issued in 2023. The most notable change in this category is the proposed reduction of 125 permits on the Wasatch Mtns unit, from 951 permits to 826 permits. We propose this 13% reduction to compensate for a decrease in the average age of harvested bulls.

- 4) The DWR recommends 105 December archery limited-entry bull elk permits. This is 13 more permits than the 92 permits issued last year.
- 5) We recommend 128 September archery and HAMSS permits (64 September archery and 64 HAMSS), an increase of 18 permits from the 110 permits issued last year.
- 6) The grand total of recommended limited-entry bull elk permits is 3,412 permits. This is 76 more permits than the 3,336 permits issued last year, a proposed increase of 2.3%

Please see the bull elk hunt recommendations listed in the hunt tables in this packet for a detailed breakdown of recommended permits for each individual unit. The hunt tables also show how permits are allocated among weapon types and split between residents and non-residents.





2024 RECOMMENDED LIMITED ENTRY BULL ELK PERMITS (1 of 6)

| Beaver, East | | | 2023 Permits | | | 2024 Permits | |
|------------------------|-------------|-----|--------------|------------|-----|--------------|------------|
| Weapon | Hunt Number | Res | Non Res | 2023 Total | Res | Non Res | 2024 Total |
| Archery | EB3000 | 18 | 2 | 20 | 19 | 2 | 21 |
| Early Any Legal Weapon | EB3024 | 7 | 1 | 8 | 8 | 1 | 9 |
| Mid Any Legal Weapon | EB3159 | 21 | 2 | 23 | 22 | 3 | 25 |
| Late Any Legal Weapon | EB3025 | 12 | 1 | 13 | 13 | 2 | 15 |
| Multiseason | EB3102 | 2 | 0 | 2 | 3 | 0 | 3 |
| Muzzleloader | EB3077 | 11 | 1 | 12 | 12 | 1 | 13 |
| | Grand Total | 71 | 7 | 78 | 77 | 9 | 86 |

| Book Cliffs, Bitter Creek/East | | | 2023 Permits | | | 2024 Permits | |
|--------------------------------|-------------|-----|--------------|------------|-----|--------------|------------|
| Weapon | Hunt Number | Res | Non Res | 2023 Total | Res | Non Res | 2024 Total |
| Archery | EB3160 | 19 | 2 | 21 | 20 | 2 | 22 |
| Early Any Legal Weapon | EB3162 | 7 | 2 | 9 | 8 | 1 | 9 |
| Mid Any Legal Weapon | EB3164 | 22 | 3 | 25 | 22 | 3 | 25 |
| Late Any Legal Weapon | EB3163 | 13 | 1 | 14 | 13 | 2 | 15 |
| Multiseason | EB3165 | 2 | 0 | 2 | 3 | 0 | 3 |
| Muzzleloader | EB3166 | 11 | 1 | 12 | 12 | 1 | 13 |
| | Grand Total | 74 | 9 | 83 | 78 | 9 | 87 |

| Book Cliffs, Little Creek Roadless | | | 2023 Permits | | | 2024 Permits | |
|---|-------------|-----|--------------|------------|-----|--------------|------------|
| Weapon | Hunt Number | Res | Non Res | 2023 Total | Res | Non Res | 2024 Total |
| Archery | EB3002 | 2 | 0 | 2 | 2 | 0 | 2 |
| Early Any Legal Weapon | EB3028 | 1 | 0 | 1 | 2 | 0 | 2 |
| Mid Any Legal Weapon | EB3167 | 2 | 1 | 3 | 2 | 1 | 3 |
| Multiseason | EB3104 | 1 | 0 | 1 | 1 | 0 | 1 |
| Muzzleloader | EB3079 | 1 | 0 | 1 | 1 | 0 | 1 |
| | Grand Total | 7 | 1 | 8 | 8 | 1 | 9 |



2024 RECOMMENDED LIMITED ENTRY BULL ELK PERMITS (2 of 6)

| Boulder | | | 2023 Permits | | | 2024 Permits | |
|-------------------------|-------------|-----|--------------|------------|-----|--------------|------------|
| Weapon | Hunt Number | Res | Non Res | 2023 Total | Res | Non Res | 2024 Total |
| Archery | EB3145 | 25 | 3 | 28 | 28 | 3 | 31 |
| Early Any Legal Weapon | EB3148 | 10 | 1 | 11 | 12 | 1 | 13 |
| Mid Any Legal Weapon | EB3191 | 30 | 3 | 33 | 33 | 4 | 37 |
| Late Any Legal Weapon | EB3151 | 17 | 2 | 19 | 19 | 2 | 21 |
| Multiseason | EB3156 | 3 | 0 | 3 | 4 | 0 | 4 |
| Muzzleloader | EB3154 | 15 | 2 | 17 | 17 | 2 | 19 |
| | Grand Total | 100 | 11 | 111 | 113 | 12 | 125 |
| Box Elder, Grouse Creek | | | 2023 Permits | | | 2024 Permits | |
| Weapon | Hunt Number | Res | Non Res | 2023 Total | Res | Non Res | 2024 Total |
| Early Any Legal Weapon | EB3147 | 8 | 1 | 9 | 7 | 1 | 8 |
| Mid Any Legal Weapon | EB3150 | 15 | 2 | 17 | 13 | 1 | 14 |
| Muzzleloader | EB3153 | 4 | 1 | 5 | 3 | 1 | 4 |
| | Grand Total | 27 | 4 | 31 | 23 | 3 | 26 |
| Box Elder, Pilot Mtn | | | 2023 Permits | | | 2024 Permits | |
| Weapon | Hunt Number | Res | Non Res | 2023 Total | Res | Non Res | 2024 Total |
| Archery | EB3130 | 4 | 0 | 4 | 3 | 0 | 3 |
| Early Any Legal Weapon | EB3031 | 11 | 1 | 12 | 9 | 1 | 10 |
| | Grand Total | 15 | 1 | 16 | 12 | 1 | 13 |
| Cache, Meadowville | | | 2023 Permits | | | 2024 Permits | |
| Weapon | Hunt Number | Res | Non Res | 2023 Total | Res | Non Res | 2024 Total |
| Archery | EB3003 | 13 | 2 | 15 | 13 | 1 | 14 |
| Early Any Legal Weapon | EB3032 | 5 | 1 | 6 | 5 | 1 | 6 |
| Mid Any Legal Weapon | EB3169 | 16 | 2 | 18 | 14 | 2 | 16 |
| Late Any Legal Weapon | EB3033 | 9 | 1 | 10 | 8 | 1 | 9 |
| Multiseason | EB3105 | 2 | 0 | 2 | 2 | 0 | 2 |
| Muluseason | LB3103 | _ | U | 2 | _ | U | _ |

Grand Total



Muzzleloader

2024 RECOMMENDED LIMITED ENTRY BULL ELK PERMITS (3 of 6)

| Cache, South | | | 2023 Permits | | | 2024 Permits | |
|-------------------------|-------------|-----|--------------|------------|-----|--------------|------------|
| Weapon | Hunt Number | Res | Non Res | 2023 Total | Res | Non Res | 2024 Total |
| Archery | EB3005 | 8 | 1 | 9 | 8 | 1 | 9 |
| Early Any Legal Weapon | EB3036 | 3 | 1 | 4 | 3 | 1 | 4 |
| Mid Any Legal Weapon | EB3171 | 10 | 1 | 11 | 10 | 1 | 11 |
| Late Any Legal Weapon | EB3037 | 5 | 1 | 6 | 5 | 1 | 6 |
| Multiseason | EB3107 | 1 | 0 | 1 | 1 | 0 | 1 |
| Muzzleloader | EB3083 | 4 | 1 | 5 | 4 | 1 | 5 |
| | Grand Total | 31 | 5 | 36 | 31 | 5 | 36 |
| Diamond Mtn | | | 2023 Permits | | | 2024 Permits | |
| Weapon | Hunt Number | Res | Non Res | 2023 Total | Res | Non Res | 2024 Total |
| Archery | EB3020 | 20 | 2 | 22 | 21 | 2 | 23 |
| Early Any Legal Weapon | EB3068 | 8 | 1 | 9 | 8 | 1 | 9 |
| Mid Any Legal Weapon | EB3069 | 22 | 3 | 25 | 24 | 3 | 27 |
| Late Any Legal Weapon | EB3196 | 13 | 2 | 15 | 14 | 2 | 16 |
| Multiseason | EB3122 | 3 | 0 | 3 | 3 | 0 | 3 |
| Muzzleloader | EB3098 | 12 | 1 | 13 | 13 | 1 | 14 |
| | Grand Total | 78 | 9 | 87 | 83 | 9 | 92 |
| Fillmore, Pahvant | | | 2023 Permits | | | 2024 Permits | |
| Weapon | Hunt Number | Res | Non Res | 2023 Total | Res | Non Res | 2024 Total |
| Archery | EB3008 | 15 | 2 | 17 | 17 | 2 | 19 |
| Early Any Legal Weapon | EB3042 | 6 | 1 | 7 | 7 | 1 | 8 |
| Mid Any Legal Weapon | EB3181 | 18 | 2 | 20 | 20 | 2 | 22 |
| Late Any Legal Weapon | EB3043 | 10 | 1 | 11 | 12 | 1 | 13 |
| Multiseason | EB3110 | 2 | 0 | 2 | 2 | 0 | 2 |
| Muzzleloader | EB3086 | 9 | 1 | 10 | 10 | 1 | 11 |
| | Grand Total | 60 | 7 | 67 | 68 | 7 | 75 |
| Fishlake/Thousand Lakes | | | 2023 Permits | | | 2024 Permits | |
| Weapon | Hunt Number | Res | Non Res | 2023 Total | Res | Non Res | 2024 Total |
| Archery | EB3018 | 66 | 7 | 73 | 77 | 9 | 86 |
| Early Any Legal Weapon | EB3063 | 27 | 3 | 30 | 31 | 4 | 35 |
| Mid Any Legal Weapon | EB3064 | 78 | 9 | 87 | 92 | 10 | 102 |
| Late Any Legal Weapon | EB3065 | 45 | 5 | 50 | 53 | 6 | 59 |
| Multiseason | EB3120 | 8 | 1 | 9 | 9 | 1 | 10 |
| | | | | | ŀ | | |

EB3096

Grand Total



2024 RECOMMENDED LIMITED ENTRY BULL ELK PERMITS (4 of 6)

| La Sal, Dolores Triangle | | | 2023 Permits | | | 2024 Permits | |
|--------------------------|-------------|-----|--------------|------------|-----|--------------|------------|
| Weapon | Hunt Number | Res | Non Res | 2023 Total | Res | Non Res | 2024 Total |
| Late Any Legal Weapon | EB3044 | 6 | 1 | 7 | 6 | 1 | 7 |
| | Grand Total | 6 | 1 | 7 | 6 | 1 | 7 |
| La Sal, La Sal Mtns | | | 2023 Permits | | | 2024 Permits | |
| Weapon | Hunt Number | Res | Non Res | 2023 Total | Res | Non Res | 2024 Total |
| Archery | EB3009 | 33 | 4 | 37 | 36 | 4 | 40 |
| Early Any Legal Weapon | EB3045 | 13 | 2 | 15 | 14 | 2 | 16 |
| Mid Any Legal Weapon | EB3183 | 39 | 4 | 43 | 42 | 5 | 47 |
| Late Any Legal Weapon | EB3046 | 22 | 3 | 25 | 24 | 3 | 27 |
| Multiseason | EB3111 | 4 | 0 | 4 | 5 | 0 | 5 |
| Muzzleloader | EB3087 | 20 | 2 | 22 | 22 | 2 | 24 |
| | Grand Total | 131 | 15 | 146 | 143 | 16 | 159 |
| Manti | | | 2023 Permits | | | 2024 Permits | |
| Weapon | Hunt Number | Res | Non Res | 2023 Total | Res | Non Res | 2024 Total |
| Archery | EB3006 | 148 | 17 | 165 | 153 | 17 | 170 |
| Early Any Legal Weapon | EB3038 | 61 | 7 | 68 | 63 | 7 | 70 |
| Mid Any Legal Weapon | EB3126 | 176 | 20 | 196 | 182 | 20 | 202 |
| Late Any Legal Weapon | EB3039 | 102 | 11 | 113 | 104 | 12 | 116 |
| Multiseason | EB3108 | 18 | 2 | 20 | 18 | 2 | 20 |
| Muzzleloader | EB3084 | 89 | 10 | 99 | 92 | 10 | 102 |
| | Grand Total | 594 | 67 | 661 | 612 | 68 | 680 |
| Monroe | | | 2023 Permits | | | 2024 Permits | |
| Weapon | Hunt Number | Res | Non Res | 2023 Total | Res | Non Res | 2024 Total |
| Archery | EB3010 | 13 | 2 | 15 | 17 | 2 | 19 |
| Early Any Legal Weapon | EB3047 | 5 | 1 | 6 | 7 | 1 | 8 |
| Mid Any Legal Weapon | EB3185 | 16 | 2 | 18 | 20 | 2 | 22 |
| Late Any Legal Weapon | EB3048 | 9 | 1 | 10 | 12 | 1 | 13 |
| Multiseason | EB3112 | 2 | 0 | 2 | 2 | 0 | 2 |
| Muzzleloader | EB3088 | 8 | 1 | 9 | 10 | 1 | 11 |
| | | | _ | | i | _ | |

Grand Total 53 7 60



Muzzleloader

2024 RECOMMENDED LIMITED ENTRY BULL ELK PERMITS (5 of 6)

| WILDLIFE RESOURCES | | | | | | | |
|----------------------------|-------------|-----|--------------|------------|-----|--------------|------------|
| Mt Dutton | | | 2023 Permits | | | 2024 Permits | |
| Weapon | Hunt Number | Res | Non Res | 2023 Total | Res | Non Res | 2024 Total |
| Archery | EB3011 | 14 | 2 | 16 | 16 | 2 | 18 |
| Early Any Legal Weapon | EB3049 | 6 | 1 | 7 | 6 | 1 | 7 |
| Mid Any Legal Weapon | EB3187 | 17 | 2 | 19 | 19 | 2 | 21 |
| Late Any Legal Weapon | EB3050 | 10 | 1 | 11 | 11 | 1 | 12 |
| Multiseason | EB3113 | 2 | 0 | 2 | 2 | 0 | 2 |
| Muzzleloader | EB3089 | 9 | 1 | 10 | 10 | 1 | 11 |
| | Grand Total | 58 | 7 | 65 | 64 | 7 | 71 |
| Nebo/San Pitch Mtns | | | 2023 Permits | | | 2024 Permits | |
| Weapon | Hunt Number | Res | Non Res | 2023 Total | Res | Non Res | 2024 Total |
| Archery | EB3173 | 18 | 2 | 20 | 18 | 2 | 20 |
| Early Any Legal Weapon | EB3175 | 7 | 1 | 8 | 7 | 1 | 8 |
| Mid Any Legal Weapon | EB3177 | 22 | 2 | 24 | 22 | 2 | 24 |
| Late Any Legal Weapon | EB3176 | 13 | 1 | 14 | 13 | 1 | 14 |
| Multiseason | EB3178 | 2 | 0 | 2 | 2 | 0 | 2 |
| Muzzleloader | EB3179 | 11 | 1 | 12 | 11 | 1 | 12 |
| | Grand Total | 73 | 7 | 80 | 73 | 7 | 80 |
| North Slope, Three Corners | | | 2023 Permits | | | 2024 Permits | |
| Weapon | Hunt Number | Res | Non Res | 2023 Total | Res | Non Res | 2024 Total |
| Archery | EB3013 | 5 | 1 | 6 | 6 | 1 | 7 |
| Mid Any Legal Weapon | EB3053 | 13 | 1 | 14 | 13 | 2 | 15 |
| Multiseason | EB3115 | 1 | 0 | 1 | 1 | 0 | 1 |
| Muzzleloader | EB3091 | 4 | 0 | 4 | 4 | 0 | 4 |
| | Grand Total | 23 | 2 | 25 | 24 | 3 | 27 |
| Panguitch Lake | | | 2023 Permits | | | 2024 Permits | |
| Weapon | Hunt Number | Res | Non Res | 2023 Total | Res | Non Res | 2024 Total |
| Archery | EB3015 | 12 | 1 | 13 | 13 | 2 | 15 |
| Early Any Legal Weapon | EB3056 | 5 | 0 | 5 | 6 | 0 | 6 |
| Mid Any Legal Weapon | EB3189 | 14 | 2 | 16 | 16 | 2 | 18 |
| Late Any Legal Weapon | EB3057 | 8 | 1 | 9 | 9 | 1 | 10 |
| Multiseason | EB3117 | 2 | 0 | 2 | 2 | 0 | 2 |
| | | | | | ł | | |

EB3093

Grand Total



2024 RECOMMENDED LIMITED ENTRY BULL ELK PERMITS (6 of 6)

| San Juan Bull Elk | | | 2023 Permits | | | 2024 Permits | |
|------------------------|-------------|-----|--------------|------------|-----|--------------|------------|
| Weapon | Hunt Number | Res | Non Res | 2023 Total | Res | Non Res | 2024 Total |
| Archery | EB3019 | 21 | 2 | 23 | 23 | 3 | 26 |
| Early Any Legal Weapon | EB3066 | 8 | 1 | 9 | 10 | 1 | 11 |
| Mid Any Legal Weapon | EB3194 | 24 | 3 | 27 | 28 | 3 | 31 |
| Late Any Legal Weapon | EB3067 | 13 | 2 | 15 | 16 | 2 | 18 |
| Multiseason | EB3121 | 3 | 0 | 3 | 3 | 0 | 3 |
| Muzzleloader | EB3097 | 13 | 1 | 14 | 14 | 2 | 16 |
| | Grand Total | 82 | 9 | 91 | 94 | 11 | 105 |

| Southwest Desert, South | | | 2023 Permits | | | 2024 Permits | |
|-------------------------|-------------|-----|--------------|------------|-----|--------------|------------|
| Weapon | Hunt Number | Res | Non Res | 2023 Total | Res | Non Res | 2024 Total |
| Archery | EB3146 | 28 | 3 | 31 | 32 | 4 | 36 |
| Early Any Legal Weapon | EB3149 | 11 | 2 | 13 | 13 | 2 | 15 |
| Mid Any Legal Weapon | EB3198 | 33 | 4 | 37 | 38 | 4 | 42 |
| Late Any Legal Weapon | EB3152 | 19 | 2 | 21 | 22 | 2 | 24 |
| Multiseason | EB3157 | 4 | 0 | 4 | 4 | 0 | 4 |
| Muzzleloader | EB3155 | 17 | 2 | 19 | 19 | 2 | 21 |
| | Grand Total | 112 | 13 | 125 | 128 | 14 | 142 |

| Wasatch Mtns | | | 2023 Permits | | | 2024 Permits | |
|------------------------|-------------|-----|--------------|------------|-----|--------------|------------|
| Weapon | Hunt Number | Res | Non Res | 2023 Total | Res | Non Res | 2024 Total |
| Archery | EB3022 | 214 | 24 | 238 | 185 | 21 | 206 |
| Early Any Legal Weapon | EB3072 | 87 | 10 | 97 | 76 | 9 | 85 |
| Mid Any Legal Weapon | EB3127 | 254 | 28 | 282 | 220 | 25 | 245 |
| Late Any Legal Weapon | EB3073 | 146 | 16 | 162 | 127 | 14 | 141 |
| Multiseason | EB3124 | 26 | 3 | 29 | 22 | 3 | 25 |
| Muzzleloader | EB3100 | 129 | 14 | 143 | 112 | 12 | 124 |
| | Grand Total | 856 | 95 | 951 | 742 | 84 | 826 |



2024 RECOMMENDED LIMITED ENTRY BULL ELK PERMITS

| Limited Entry Late Archery Bull Elk | | | | 2023 Permits | | | 2024 Permits | |
|--|--------------|-------------|-----|-----------------|---------------|-----|-----------------|---------------|
| Hunt Name | Weapon | Hunt Number | Res | Non Res | 2023 Total | Res | Non Res | 2024 Total |
| Beaver, East | Late Archery | EB3158 | 4 | 1 | 5 | 9 | 1 | 10 |
| Book Cliffs, Bitter Creek/East | Late Archery | EB3161 | 4 | 1 | 5 | 4 | 1 | 5 |
| Boulder | Late Archery | EB3190 | 4 | 1 | 5 | 4 | 1 | 5 |
| Cache, Meadowville | Late Archery | EB3168 | 4 | 1 | 5 | 4 | 1 | 5 |
| Cache, South | Late Archery | EB3170 | 4 | 1 | 5 | 4 | 1 | 5 |
| Diamond Mtn | Late Archery | EB3195 | 4 | 1 | 5 | 4 | 1 | 5 |
| Fillmore, Pahvant | Late Archery | EB3180 | 4 | 1 | 5 | 9 | 1 | 10 |
| Fishlake/Thousand Lakes | Late Archery | EB3192 | 4 | 1 | 5 | 4 | 1 | 5 |
| La Sal, La Sal Mtns | Late Archery | EB3182 | 4 | 1 | 5 | 4 | 1 | 5 |
| Manti | Late Archery | EB3172 | 6 | 1 | 7 | 6 | 1 | 7 |
| Monroe | Late Archery | EB3184 | 4 | 1 | 5 | 4 | 1 | 5 |
| Mt Dutton | Late Archery | EB3186 | 4 | 1 | 5 | 7 | 1 | 8 |
| Nebo/San Pitch Mtns | Late Archery | EB3174 | 4 | 1 | 5 | 4 | 1 | 5 |
| Panguitch Lake | Late Archery | EB3188 | 4 | 1 | 5 | 4 | 1 | 5 |
| San Juan Bull Elk | Late Archery | EB3193 | 4 | 1 | 5 | 4 | 1 | 5 |
| Southwest Desert, South | Late Archery | EB3197 | 4 | 1 | 5 | 4 | 1 | 5 |
| Wasatch Mtns | Late Archery | EB3199 | 9 | 1 | 10 | 9 | 1 | 10 |
| | | Grand Total | 75 | 17 | 92 | 88 | 17 | 105 |



2024 RECOMMENDED LIMITED ENTRY BULL ELK PERMITS

| Limited Entry HAMSS Bull Elk | | | 2023 Permits | | | 2024 Permits | |
|------------------------------|--------|-------------------|-----------------|---------------|-----|-----------------|---------------|
| Hunt Name | Weapon | Hunt Number Re | s Non Res | 2023 Total | Res | Non Res | 2024 Total |
| Barney Top/Kaiparowits | HAMSS | EB3142 9 | 1 | 10 | 9 | 1 | 10 |
| Cache, North | HAMSS | EB3139 20 | 2 | 22 | 25 | 3 | 28 |
| Southwest Desert, North | HAMSS | EB3143 9 | 1 | 10 | 12 | 1 | 13 |
| West Desert, Deep Creek | HAMSS | EB3144 12 | . 1 | 13 | 12 | 1 | 13 |
| | | Grand Total 50 | 5 | 55 | 58 | 6 | 64 |

| Limited Entry Bull Elk September Archery | | | | 2023 Permits | | | 2024 Permits | |
|---|-------------------|----------------|-----|-----------------|---------------|-----|-----------------|---------------|
| Hunt Name | Weapon | Hunt Number | Res | Non Res | 2023 Total | Res | Non Res | 2024 Total |
| Barney Top/Kaiparowits | September Archery | EB3135 | 9 | 1 | 10 | 9 | 1 | 10 |
| Cache, North | September Archery | EB3132 | 20 | 2 | 22 | 25 | 3 | 28 |
| Southwest Desert, North | September Archery | EB3136 | 9 | 1 | 10 | 12 | 1 | 13 |
| West Desert, Deep Creek | September Archery | EB3137 | 12 | 1 | 13 | 12 | 1 | 13 |
| | | Grand Total | 50 | 5 | 55 | 58 | 6 | 64 |



2024 LIMITED ENTRY ELK AVERAGE AGES AND OBJECTIVES

| Unit | Objective | 2021 | 2022 | 2023 | 3-Year Average |
|--------------------------------|-----------|------|------|------|----------------|
| Beaver, East | 6.5-7.0 | 8.4 | 8.6 | 9.1 | 8.7 |
| Book Cliffs, Bitter Creek/East | 6.0-6.5 | 5.2 | 6.2 | 6.5 | 6.0 |
| Book Cliffs, Little Creek | 6.5-7.0 | 8.3 | 6.3 | 8.1 | 7.6 |
| Boulder/Kaiparowits | 6.5-7.0 | 7.8 | 8.4 | 8.4 | 8.2 |
| Box Elder, Grouse Creek | 5.5-6.0 | 6.4 | 5.0 | 5.6 | 5.7 |
| Box Elder, Pilot Mtn | 5.5-6.0 | 5.7 | 8.2 | 6.0 | 6.6 |
| Cache, Meadowville | 6.0-6.5 | 7.0 | 5.6 | 5.6 | 6.1 |
| Cache, South | 6.0-6.5 | 6.6 | 6.6 | 6.4 | 6.5 |
| Diamond Mtn | 5.5-6.0 | 7.4 | 7.7 | 7.0 | 7.4 |
| Fillmore, Pahvant | 6.5-7.0 | 7.5 | 8.7 | 7.7 | 8.0 |
| Fishlake/Thousand Lakes | 5.5-6.0 | 6.9 | 7.2 | 7.5 | 7.2 |
| La Sal, La Sal Mtns | 5.5-6.0 | 6.2 | 6.5 | 5.7 | 6.1 |
| Manti | 5.5-6.0 | 6.5 | 6.6 | 6.1 | 6.4 |
| Monroe | 6.0-6.5 | 7.7 | 7.4 | 9.1 | 8.1 |
| Mt Dutton | 6.0-6.5 | 7.5 | 7.7 | 7.8 | 7.7 |
| Nebo/San Pitch Mtns | 5.5-6.0 | 7.2 | 7.5 | 6.6 | 7.1 |
| North Slope, Three Corners | 5.5-6.0 | 5.5 | 5.4 | 5.7 | 5.5 |
| Panguitch Lake | 6.0-6.5 | 6.7 | 7.6 | 7.8 | 7.4 |
| San Juan Bull Elk | 6.5-7.0 | 7.7 | 8.3 | 7.6 | 7.9 |
| Southwest Desert, South | 6.0-6.5 | 6.3 | 8.4 | 8.1 | 7.6 |
| Wasatch Mtns | 5.5-6.0 | 5.9 | 5.7 | 5.0 | 5.5 |



State of Utah DEPARTMENT OF NATURAL RESOURCES

JOEL FERRY
Executive Director

Division of Wildlife Resources

J. SHIRLEY
Division Director

MEMORANDUM

TO: Utah Wildlife Board / Regional Advisory Councils

FROM: Dax Mangus, Big Game Coordinator

DATE: March 27, 2024

SUBJECT: Overview of 2024 buck pronghorn permit recommendations

Utah Division of Wildlife Resources biologists and staff have evaluated aerial counts and ground-classification information to examine population status, sex ratios and reproductive rates in the state's pronghorn populations. The count and classification data — along with harvest data that includes the tooth ages of pronghorn bucks — have informed the DWR's recommendations for 2024 buck pronghorn permits.

The Utah Pronghorn Statewide Management Plan directs the DWR to manage pronghorn bucks for an average age of 2-3 years old at the time of harvest. After evaluating the collected data in the context of the age objective in the statewide plan, the DWR is recommending that limited-entry buck pronghorn permits be increased from 1,351 permits to 1,506 permits. This is a proposed increase of 155 permits, or about 11%.

Utah has 28 buck pronghorn units, and all units are meeting or exceeding the 2-3 year age objective for harvested bucks. We recommend reducing permits on three units — the Box Elder, Puddle Valley; the Cache, Rich; and the San Rafael, Desert units — due to long-term drought impacts and winter mortality. We are recommending no change on four units and permit increases on 21 units. These recommendations are designed to help us maintain — or make progress toward — compliance with the objectives in the statewide management plan.

Please see the buck pronghorn hunt recommendations listed in the hunt tables in this packet for a detailed breakdown of recommended permits for each unit. The hunt tables also show how permits are allocated among weapon types and split between residents and non-residents.





2024 RECOMMENDED LIMITED ENTRY BUCK PRONGHORN PERMITS (1 of 5)

| Beaver | | | 2023 Permits | | | 2024 Permits | |
|--|---|--|--|--|-----------------------------|--|---|
| Weapon | Hunt Number | Res | Non Res | 2023 Total | Res | Non Res | 2024 Total |
| Any Legal Weapon | PB5025 | 32 | 4 | 36 | 36 | 4 | 40 |
| Archery | PB5000 | 8 | 1 | 9 | 9 | 1 | 10 |
| | Grand Total | 40 | 5 | 45 | 45 | 5 | 50 |
| Book Cliffs, Bitter Creek | | | 2023 Permits | | | 2024 Permits | |
| Weapon | Hunt Number | Res | Non Res | 2023 Total | Res | Non Res | 2024 Total |
| Any Legal Weapon | PB5026 | 40 | 4 | 44 | 47 | 5 | 52 |
| Archery | PB5001 | 10 | 1 | 11 | 12 | 1 | 13 |
| | Grand Total | 50 | 5 | 55 | 59 | 6 | 65 |
| Book Cliffs, South | | | 2023 Permits | | | 2024 Permits | |
| Weapon | Hunt Number | Res | Non Res | 2023 Total | Res | Non Res | 2024 Total |
| Any Legal Weapon | PB5027 | 25 | 3 | 28 | 27 | 3 | 30 |
| Archery | PB5002 | 6 | 1 | 7 | 7 | 1 | 8 |
| | Grand Total | 31 | 4 | 35 | 34 | 4 | 38 |
| | | | | | | | |
| Box Elder, Promontory | | | 2023 Permits | | | 2024 Permits | |
| Box Elder, Promontory Weapon | Hunt Number | Res | 2023 Permits Non Res | 2023 Total | Res | 2024 Permits Non Res | 2024 Total |
| | Hunt Number PB5028 | Res | | 2023 Total | Res | | 2024 Total |
| Weapon | | | Non Res | | I | Non Res | |
| Weapon Any Legal Weapon | PB5028 | 13 | Non Res | 14 | 14 | Non Res | 16 |
| Weapon Any Legal Weapon | PB5028 PB5003 | 13 | Non Res 1 0 | 14 | 14 | Non Res 2 0 | 16 4 |
| Weapon Any Legal Weapon Archery | PB5028 PB5003 | 13 | Non Res 1 0 1 | 14 | 14 | Non Res 2 0 2 | 16 4 |
| Weapon Any Legal Weapon Archery Box Elder, Puddle Valley | PB5028 PB5003 Grand Total | 13 4 17 | Non Res 1 0 1 2023 Permits | 14 4 18 | 14 4 18 | Non Res 2 0 2 2024 Permits | 16 4 20 |
| Weapon Any Legal Weapon Archery Box Elder, Puddle Valley Weapon | PB5028 PB5003 Grand Total Hunt Number | 13 4 17 Res | Non Res 1 0 1 2023 Permits Non Res | 14 4 18 2023 Total | 14 4 18 Res | Non Res 2 0 2 2 2024 Permits Non Res | 16 4 20 2024 Total |
| Weapon Any Legal Weapon Archery Box Elder, Puddle Valley Weapon Any Legal Weapon | PB5028 PB5003 Grand Total Hunt Number PB5029 | 13 4 17 Res | Non Res 1 0 1 2023 Permits Non Res | 14 4 18 2023 Total 22 | 14 4 18 Res | Non Res 2 0 2 2 2024 Permits Non Res 2 | 16 4 20 2024 Total 16 |
| Weapon Any Legal Weapon Archery Box Elder, Puddle Valley Weapon Any Legal Weapon | PB5028 PB5003 Grand Total Hunt Number PB5029 PB5004 | 13 4 17 Res 20 5 | Non Res 1 0 1 2023 Permits Non Res 2 1 | 14 4 18 2023 Total 22 6 | 14 4 18 Res 14 3 | Non Res 2 0 2 2024 Permits Non Res 2 1 | 16 4 20 2024 Total 16 4 |
| Weapon Any Legal Weapon Archery Box Elder, Puddle Valley Weapon Any Legal Weapon Archery | PB5028 PB5003 Grand Total Hunt Number PB5029 PB5004 | 13 4 17 Res 20 5 | Non Res 1 0 1 2023 Permits Non Res 2 1 3 | 14 4 18 2023 Total 22 6 | 14 4 18 Res 14 3 | Non Res 2 0 2 2024 Permits Non Res 2 1 3 | 16 4 20 2024 Total 16 4 |
| Weapon Any Legal Weapon Archery Box Elder, Puddle Valley Weapon Any Legal Weapon Archery Box Elder, Snowville | PB5028 PB5003 Grand Total Hunt Number PB5029 PB5004 Grand Total | 13 4 17 Res 20 5 25 | Non Res 1 0 1 2023 Permits Non Res 2 1 3 2023 Permits | 14 4 18 2023 Total 22 6 28 | 14 4 18 Res 14 3 17 | Non Res 2 0 2 2024 Permits Non Res 2 1 3 2024 Permits | 16 4 20 2024 Total 16 4 20 |
| Weapon Any Legal Weapon Archery Box Elder, Puddle Valley Weapon Any Legal Weapon Archery Box Elder, Snowville Weapon | PB5028 PB5003 Grand Total Hunt Number PB5029 PB5004 Grand Total Hunt Number | 13 4 17 Res 20 5 25 | Non Res 1 0 1 2023 Permits Non Res 2 1 3 2023 Permits Non Res | 14 4 18 2023 Total 22 6 28 2023 Total | 14 4 18 Res 14 3 17 | Non Res 2 0 2 2024 Permits Non Res 2 1 3 2024 Permits Non Res Non Res 2 1 3 2024 Permits Non Res Non | 16 4 20 2024 Total 16 4 20 |



2024 RECOMMENDED LIMITED ENTRY BUCK PRONGHORN PERMITS (2 of 5)

| Box Elder, West | | | 2023 Permits | | : | 2024 Permit | s |
|---------------------------|-------------|-----|--------------|------------|-----|-------------|------------|
| Weapon | Hunt Number | Res | Non Res | 2023 Total | Res | Non Res | 2024 Total |
| Any Legal Weapon | PB5031 | 32 | 4 | 36 | 35 | 4 | 39 |
| Archery | PB5006 | 8 | 1 | 9 | 9 | 1 | 10 |
| | Grand Total | 40 | 5 | 45 | 44 | 5 | 49 |
| Cache, Rich | | | 2023 Permits | | : | 2024 Permit | s |
| Weapon | Hunt Number | Res | Non Res | 2023 Total | Res | Non Res | 2024 Total |
| Any Legal Weapon | PB5073 | 7 | 1 | 8 | 3 | 1 | 4 |
| Archery | PB5074 | 2 | 1 | 3 | 2 | 1 | 3 |
| Muzzleloader | PB5075 | 2 | 1 | 3 | 1 | 1 | 2 |
| | Grand Total | 11 | 3 | 14 | 6 | 3 | 9 |
| Diamond Mtn/Bonanza | | | 2023 Permits | | : | 2024 Permit | s |
| Weapon | Hunt Number | Res | Non Res | 2023 Total | Res | Non Res | 2024 Total |
| Any Legal Weapon | PB5047 | 46 | 5 | 51 | 50 | 6 | 56 |
| Archery | PB5016 | 15 | 2 | 17 | 17 | 2 | 19 |
| Muzzleloader | PB5060 | 15 | 2 | 17 | 17 | 2 | 19 |
| | Grand Total | 76 | 9 | 85 | 84 | 10 | 94 |
| Fillmore, Oak Creek South | | | 2023 Permits | | : | 2024 Permit | s |
| Weapon | Hunt Number | Res | Non Res | 2023 Total | Res | Non Res | 2024 Total |
| Any Legal Weapon | PB5033 | 30 | 3 | 33 | 35 | 4 | 39 |
| Archery | PB5008 | 10 | 1 | 11 | 12 | 1 | 13 |
| Muzzleloader | PB5065 | 10 | 1 | 11 | 12 | 1 | 13 |
| | Grand Total | 50 | 5 | 55 | 59 | 6 | 65 |
| Kaiparowits | | | 2023 Permits | | : | 2024 Permit | s |
| Weapon | Hunt Number | Res | Non Res | 2023 Total | Res | Non Res | 2024 Total |
| | DD 500.4 | | | 0 | ١ , | • | • |
| Any Legal Weapon | PB5034 | 2 | 0 | 2 | 2 | 0 | 2 |



2024 RECOMMENDED LIMITED ENTRY BUCK PRONGHORN PERMITS (3 of 5)

| La Sal, Potash/South Cisco | | | 2023 Permits | | | 2024 Permits | |
|--|------------------|-----|--------------|------------|-----|--------------|------------|
| Weapon | Hunt Number | Res | Non Res | 2023 Total | Res | Non Res | 2024 Total |
| Any Legal Weapon | PB5035 | 16 | 2 | 18 | 19 | 2 | 21 |
| Archery | PB5009 | 5 | 0 | 5 | 5 | 0 | 5 |
| | Grand Total | 21 | 2 | 23 | 24 | 2 | 26 |
| Mt Dutton/Paunsaugunt | | | 2023 Permits | | | 2024 Permits | |
| Weapon | Hunt Number | Res | Non Res | 2023 Total | Res | Non Res | 2024 Total |
| Any Legal Weapon | PB5331 | 29 | 3 | 32 | 29 | 3 | 32 |
| Archery | PB5332 | 7 | 1 | 8 | 7 | 1 | 8 |
| | Grand Total | 36 | 4 | 40 | 36 | 4 | 40 |
| Nine Mile, Anthro-Myton Bench | | | 2023 Permits | | | 2024 Permits | |
| Weapon | Hunt Number | Res | Non Res | 2023 Total | Res | Non Res | 2024 Total |
| Any Legal Weapon | PB5037 | 70 | 8 | 78 | 77 | 9 | 86 |
| Archery | PB5011 | 23 | 3 | 26 | 26 | 3 | 29 |
| Muzzleloader | PB5059 | 23 | 3 | 26 | 26 | 3 | 29 |
| | Grand Total | 116 | 14 | 130 | 129 | 15 | 144 |
| Nine Mile, Range Creek | | | 2023 Permits | | | 2024 Permits | |
| Weapon | Hunt Number | Res | Non Res | 2023 Total | Res | Non Res | 2024 Total |
| Any Legal Weapon | PB5038 | 8 | 1 | 9 | 9 | 1 | 10 |
| Archery | PB5053 | 2 | 0 | 2 | 3 | 0 | 3 |
| | Grand Total | 10 | 1 | 11 | 12 | 1 | 13 |
| North Slope, Summit | | | 2023 Permits | | | 2024 Permits | |
| Weapon | Hunt Number | Res | Non Res | 2023 Total | Res | Non Res | 2024 Total |
| Any Legal Weapon | PB5039 | 11 | 1 | 12 | 13 | 2 | 15 |
| | Grand Total | 11 | 1 | 12 | 13 | 2 | 15 |
| North Slope, Three Corners/West Daggett | | | 2023 Permits | | | 2024 Permits | |
| Weapon | Hunt Number | Res | Non Res | 2023 Total | Res | Non Res | 2024 Total |
| Any Legal Weapon | PB5040 | 27 | 3 | 30 | 31 | 4 | 35 |
| • • • | | | | 40 | 11 | | 10 |
| Archery | PB5012 | 9 | 1 | 10 | 11 | 1 | 12 |
| Archery Muzzleloader | PB5012 PB5066 | 9 | 1 | 10 | 11 | 1 | 12 |



2024 RECOMMENDED LIMITED ENTRY BUCK PRONGHORN PERMITS (4 of 5)

| Panguitch Lake/Zion, North | | | 2023 Permits | | | 2024 Permits | |
|----------------------------|-------------|-----|--------------|------------|-----|--------------|------------|
| Weapon | Hunt Number | Res | Non Res | 2023 Total | Res | Non Res | 2024 Total |
| Any Legal Weapon | PB5041 | 21 | 2 | 23 | 21 | 2 | 23 |
| Archery | PB5054 | 7 | 1 | 8 | 7 | 1 | 8 |
| Muzzleloader | PB5061 | 7 | 1 | 8 | 7 | 1 | 8 |
| | Grand Total | 35 | 4 | 39 | 35 | 4 | 39 |
| Parker Mtn | | | 2023 Permits | | | 2024 Permits | |
| Weapon | Hunt Number | Res | Non Res | 2023 Total | Res | Non Res | 2024 Total |
| Any Legal Weapon | PB5076 | 27 | 3 | 30 | 40 | 5 | 45 |
| Archery | PB5077 | 9 | 1 | 10 | 13 | 2 | 15 |
| Muzzleloader | PB5078 | 9 | 1 | 10 | 13 | 2 | 15 |
| | Grand Total | 45 | 5 | 50 | 66 | 9 | 75 |
| Pine Valley | | | 2023 Permits | | | 2024 Permits | |
| Weapon | Hunt Number | Res | Non Res | 2023 Total | Res | Non Res | 2024 Total |
| Any Legal Weapon | PB5042 | 18 | 2 | 20 | 20 | 2 | 22 |
| Archery | PB5013 | 6 | 1 | 7 | 6 | 1 | 7 |
| Muzzleloader | PB5062 | 6 | 1 | 7 | 6 | 1 | 7 |
| | Grand Total | 30 | 4 | 34 | 32 | 4 | 36 |
| San Juan, Hatch Point | | | 2023 Permits | | | 2024 Permits | |
| Weapon | Hunt Number | Res | Non Res | 2023 Total | Res | Non Res | 2024 Total |
| Any Legal Weapon | PB5044 | 4 | 0 | 4 | 6 | 0 | 6 |
| | Grand Total | 4 | 0 | 4 | 6 | 0 | 6 |
| San Rafael, Desert | | | 2023 Permits | | | 2024 Permits | |
| Weapon | Hunt Number | Res | Non Res | 2023 Total | Res | Non Res | 2024 Total |
| Any Legal Weapon | PB5045 | 8 | 1 | 9 | 4 | 1 | 5 |
| Archery | PB5055 | 2 | 0 | 2 | 1 | 0 | 1 |
| | Grand Total | 10 | 1 | 11 | 5 | 1 | 6 |



2024 RECOMMENDED LIMITED ENTRY BUCK PRONGHORN PERMITS (5 of 5)

| WILDLIFE RESOURCES | | | | | | | |
|---------------------------|-------------|-----|--------------|------------|-----|-------------|------------|
| San Rafael, North | | | 2023 Permits | | : | 2024 Permit | s |
| Weapon | Hunt Number | Res | Non Res | 2023 Total | Res | Non Res | 2024 Total |
| Any Legal Weapon | PB5046 | 50 | 6 | 56 | 56 | 6 | 62 |
| Archery | PB5015 | 17 | 2 | 19 | 19 | 2 | 21 |
| Muzzleloader | PB5056 | 17 | 2 | 19 | 19 | 2 | 21 |
| | Grand Total | 84 | 10 | 94 | 94 | 10 | 104 |
| Southwest Desert | | | 2023 Permits | | : | 2024 Permit | s |
| Weapon | Hunt Number | Res | Non Res | 2023 Total | Res | Non Res | 2024 Total |
| Any Legal Weapon | PB5049 | 77 | 9 | 86 | 85 | 10 | 95 |
| Archery | PB5018 | 26 | 3 | 29 | 29 | 3 | 32 |
| Muzzleloader | PB5024 | 26 | 3 | 29 | 29 | 3 | 32 |
| | Grand Total | 129 | 15 | 144 | 143 | 16 | 159 |
| Vernal | | | 2023 Permits | | : | 2024 Permit | s |
| Weapon | Hunt Number | Res | Non Res | 2023 Total | Res | Non Res | 2024 Total |
| Any Legal Weapon | PB5048 | 49 | 5 | 54 | 54 | 6 | 60 |
| Archery | PB5017 | 16 | 2 | 18 | 18 | 2 | 20 |
| Muzzleloader | PB5072 | 16 | 2 | 18 | 18 | 2 | 20 |
| | Grand Total | 81 | 9 | 90 | 90 | 10 | 100 |
| West Desert, Riverbed | | | 2023 Permits | | ; | 2024 Permit | s |
| Weapon | Hunt Number | Res | Non Res | 2023 Total | Res | Non Res | 2024 Total |
| Any Legal Weapon | PB5050 | 50 | 6 | 56 | 60 | 7 | 67 |
| Archery | PB5019 | 13 | 1 | 14 | 15 | 2 | 17 |
| | Grand Total | 63 | 7 | 70 | 75 | 9 | 84 |
| West Desert, Rush Valley | | | 2023 Permits | | : | 2024 Permit | s |
| Weapon | Hunt Number | Res | Non Res | 2023 Total | Res | Non Res | 2024 Total |
| Any Legal Weapon | PB5051 | 30 | 3 | 33 | 30 | 3 | 33 |
| Archery | PB5020 | 7 | 1 | 8 | 7 | 1 | 8 |
| | Grand Total | 37 | 4 | 41 | 37 | 4 | 41 |
| West Desert, Snake Valley | | | 2023 Permits | | : | 2024 Permit | s |
| Weapon | Hunt Number | Res | Non Res | 2023 Total | Res | Non Res | 2024 Total |
| Any Legal Weapon | PB5052 | 60 | 7 | 67 | 73 | 8 | 81 |
| Archery | PB5021 | 15 | 2 | 17 | 18 | 2 | 20 |
| | Grand Total | 75 | 9 | 84 | 91 | 10 | 101 |



State of Utah DEPARTMENT OF NATURAL RESOURCES

TIMENT OF NATURAL RESOURCE

JOEL FERRY
Executive Director

Division of Wildlife Resources

J. SHIRLEY
Division Director

MEMORANDUM

TO: Utah Wildlife Board / Regional Advisory Councils

FROM: Dax Mangus, Big Game Coordinator

DATE: March 27, 2024

SUBJECT: Overview of 2024 antlerless big game permit recommendations

The attached tables summarize the Utah Division of Wildlife Resources' recommended permit allocations for the 2024 antlerless hunts. We've made these recommendations after evaluating 2023 harvest information and conducting post-hunt assessments of herd composition.

The number of permits we're proposing will help us achieve or maintain the objectives detailed in Utah's big game management plans for population size, conflict reduction and hunting opportunity. For specific information about how individual big game species are managed, please visit https://wildlife.utah.gov/biggame and scroll down to "Statewide big game management plans" to locate the plan you're interested in.

Below is a summary of the 2024 antierless hunt recommendations:

- 1) Record-setting snow and severe conditions in the winter of 2022-2023 resulted in decreased winter survival and substantial deer population reductions in many parts of northern Utah. At the same time, much of central and southern Utah saw high adult and fawn survival, as well as local deer population growth.
- 2) We recommend 80 fewer antlerless deer permits, decreasing from 530 permits to 450 permits. The antlerless deer hunts we are recommending are designed to reduce depredation on private lands, tackle urban deer issues, address chronic wasting disease hotspots and help slow the decline of range conditions.
- 3) Statewide, elk populations declined slightly last year. Antlerless permits are still needed to keep elk populations within their management objectives. The statewide elk-population objective is 79,965 elk, and the current statewide estimate is 80,600 elk. We recommend 9,971 antlerless elk permits for the public drawing, and 9,655 permits for private-lands-only hunts please see the hunt tables for details.



- 4) We recommend antlerless elk-control permits on the following units:
 - Chalk Creek
 - East Canyon
 - Henry Mtns
 - Kamas (new for 2024)
 - Morgan-South Rich
 - Ogden
 - Pine Valley
 - Zion
- 5) We recommend private-lands-only permits on the following units to increase harvest and hunting pressure on private lands. We recommend season dates from Aug. 1, 2024–Jan. 31, 2025. Hunters may use any legal weapon (and as specified by landowners) during these hunts. Private-lands-only hunts are an effective tool to address conflicts on private lands. Proposed 2024 hunting units include:

| Beaver, East | Nine Mile, Anthro-Myton Bench | | |
|-----------------------|--------------------------------------|--|--|
| Box Elder, Hansel Mtn | Nine Mile, Range Creek | | |
| Cache | North Slope, West Daggett | | |
| Chalk Creek | Panguitch Lake | | |
| Diamond Mtn | Paunsaugunt | | |
| East Canyon | San Juan | | |
| Fillmore, Pahvant | Vernal/Bonanza | | |
| Kamas | Wasatch Mtns, Avintaquin-White River | | |
| La Sal, La Sal Mtns | Wasatch Mtns, Currant Creek | | |
| Manti | Wasatch Mtns, West | | |
| Morgan-South Rich | West Desert, Tintic Valley | | |
| Mt Dutton | Yellowstone | | |
| Nebo | Zion | | |

- 6) We recommend 55 more doe pronghorn permits, increasing from 155 permits to 210 permits.
- 7) We recommend 12 antlerless moose permits, seven on the Morgan-South Rich unit and five on the Wasatch Mtns, West unit.



Page 3 March 27, 2024

8) We recommend continuing the Rocky Mountain ewe bighorn sheep hunt on the Box Elder, Newfoundland Mtns unit, with a total of five permits.

Please see the antierless hunt recommendations in the hunt tables and the attached maps for a detailed breakdown of recommended hunts, season dates, permit numbers and hunt boundaries for new hunts.





2024 DEER HERD STATUS AND ANTLERLESS PERMIT RECOMMENDATIONS

| | | | Population Estimate | | Antlerless Permits | |
|-----------------------------|-------------|--------|---------------------|--------|--------------------|------|
| Unit Name | Objective | 2021 | 2022 | 2023 | 2023 | 2024 |
| Beaver | 14000 | 9400 | 9200 | 9400 | - | _ |
| Book Cliffs | 9000 | 4250 | 4400 | 5500 | - | - |
| Boulder/Kaiparowits | 8500 | 6550 | 7050 | 7650 | - | _ |
| Box Elder | 20000 | 11700 | 16700 | 17000 | 60 | 60 |
| Cache | 25000 | 17900 | 20300 | 12500 | - | _ |
| Chalk Creek | 12000 | 11250 | 11700 | 5900 | - | - |
| Diamond Mtn/Vernal/Bonanza | 13000 | 9800 | 11200 | 9500 | 125 | 125 |
| East Canyon | 13500 | 9800 | 12000 | 2400 | 40 | 30 |
| Fillmore | 9600 | 6700 | 7100 | 8000 | 30 | 30 |
| Fishlake | 7000 | 4400 | 4500 | 4600 | - | - |
| Henry Mtns | 2700 | 900 | 950 | 955 | _ | - |
| Kamas | 8000 | 7150 | 7700 | 1300 | _ | _ |
| La Sal, Dolores Triangle | 3000 | 1900 | 1900 | 1900 | - | - |
| La Sal, La Sal Mtns | 8000 | 5900 | 5500 | 5500 | - | _ |
| Manti/San Rafael | 28000 | 26500 | 28400 | 26500 | - | - |
| Monroe | 7000 | 5000 | 5000 | 5000 | 15 | 15 |
| Morgan-South Rich | 16000 | 10700 | 10800 | 1900 | - | - |
| Mt Dutton | 3200 | 2000 | 1960 | 1980 | _ | - |
| Nebo | 14000 | 13500 | 15000 | 13100 | - | - |
| Nine Mile | 8500 | 6500 | 6600 | 6300 | 75 | 65 |
| North Slope | 10000 | 5300 | 6200 | 5800 | - | - |
| Ogden | 11000 | 9900 | 9900 | 6500 | - | - |
| Oquirrh-Stansbury | 11600 | 9600 | 9900 | 9500 | 25 | 20 |
| Panguitch Lake | 11000 | 10000 | 8600 | 9000 | - | - |
| Paunsaugunt | 6500 | 5200 | 5100 | 5400 | - | - |
| Pine Valley | 19500 | 15500 | 18000 | 16000 | 50 | 45 |
| San Juan, Abajo Mtns | 13500 | 12400 | 12400 | 11900 | 10 | 10 |
| San Juan, Elk Ridge | 2000 | 950 | 950 | 950 | - | - |
| Southwest Desert | 3500 | 2250 | 2400 | 2300 | - | - |
| Thousand Lakes | 1400 | 750 | 760 | 600 | - | - |
| Wasatch Mtns, Avintaquin | 4000 | 3700 | 4000 | 3600 | - | _ |
| Wasatch Mtns, Currant Creek | 17000 | 13500 | 16900 | 15500 | - | _ |
| Wasatch Mtns, West | 22600 | 16000 | 18700 | 12700 | - | _ |
| West Desert | 11200 | 7000 | 7800 | 7800 | - | _ |
| Yellowstone | 11000 | 7000 | 8400 | 7400 | 100 | 50 |
| Zion | 19000 | 14850 | 17000 | 16800 | - | _ |
| | Grand Total | 305700 | 334970 | 278635 | 530 | 450 |



2024 ANTLERLESS DEER HUNT RECOMMENDATIONS

| | Antlerless Deer Hunts | | | Permits | |
|----------------|------------------------------------|--------------------------------|-----------------------------|---------|------|
| Hunt Number | Hunt Name | Weapon | 2024 Season Dates | 2023 | 2024 |
| DA1049 | Ashley Valley | Archery | Aug 17 2024 - Dec 13 2024 | 75 | 75 |
| DA1001 | Box Elder, West Bear River | Archery, Muzzleloader, Shotgun | Aug 19 2024 - Oct 08 2024 | 30 | 30 |
| DA1002 | Box Elder, West Bear River | Archery, Muzzleloader, Shotgun | Nov 25 2024 - Dec 31 2024 | 30 | 30 |
| DA1027 | East Canyon, Davis-North Salt Lake | Any Legal Weapon | Aug 01 2024 - Sept 15 2024 | 40 | 30 |
| DA1048 | Fillmore City | Archery | Aug 01 2024 - Sept 04 2024 | 15 | 15 |
| DA1045 | Fillmore, Oak City | Archery | Aug 01 2024 - Sept 04 2024 | 15 | 15 |
| DA1003 | Monroe/Plateau, Sevier Valley | Archery, Muzzleloader, Shotgun | Sept 02 2024 - Sept 30 2024 | 15 | 15 |
| DA1044 | Myton * | Any Legal Weapon | Sept 28 2024 - Dec 13 2024 | 100 | 50 |
| DA1041 | Nine Mile, Green River Valley | Any Legal Weapon | Oct 05 2024 - Oct 27 2024 | 25 | 15 |
| DA1030 | Nine Mile, Price River Valley | Archery | Aug 17 2024 - Sept 13 2024 | 25 | 25 |
| DA1046 | Nine Mile, Price River Valley | Archery, Muzzleloader, Shotgun | Sept 14 2024 - Oct 13 2024 | 25 | 25 |
| DA1031 | Oquirrh-Stansbury, Settlement Cyn | Archery | Aug 17 2024 - Sept 13 2024 | 25 | 20 |
| DA1009 | Pine Valley, Enterprise | Any Legal Weapon | Aug 01 2024 - Aug 16 2024 | 25 | 25 |
| DA1018 | Pine Valley, New Harmony | Archery, Muzzleloader, Shotgun | Aug 01 2024 - Aug 15 2024 | 25 | 20 |
| DA1033 | San Juan, Monticello | Archery | Aug 01 2024 - Sept 13 2024 | 5 | 5 |
| DA1042 | San Juan, Monticello | Archery | Nov 25 2024 - Dec 31 2024 | 5 | 5 |
| DA1047 | Vernal-Ouray Valley * | Any Legal Weapon | Sept 28 2024 - Dec 13 2024 | 50 | 50 |
| | * designates two-doe permit | | Grand Total | 530 | 450 |



2024 ELK HERD STATUS AND ANTLERLESS PERMIT RECOMMENDATIONS

| | | | Population Estimate | • | Antierless | Permits |
|-----------------------------|-------------|-------|---------------------|-------|----------------|----------------|
| Unit Name | Objective | 2021 | 2022 | 2023 | 2023 | 2024 |
| Beaver | 1150-1350 | 850 | 900 | 900 | 60 | 60 |
| Book Cliffs | 7500 | 5500 | 4300 | 5300 | 293 | 293 |
| Boulder/Kaiparowits | 1200-1700 | 1200 | 1250 | 1300 | 49 | 55 |
| Box Elder | 1075 | 700 | 900 | 1150 | 10 | 30 |
| Cache | 2300 | 3350 | 1950 | 1600 | 560 | 200 |
| Chalk Creek | 3200 | 4400 | 4000 | 4200 | 350 | 350 |
| Diamond Mtn/Vernal/Bonanza | 3000 | 3800 | 3200 | 3000 | 650 | 600 |
| East Canyon | 1800 | 3000 | 2900 | 2900 | 360 | 300 |
| Fillmore | 1450-1750 | 1350 | 1400 | 1500 | 120 | 150 |
| Fishlake/Thousand Lakes | 5000-5900 | 5450 | 4500 | 4750 | 220 | 220 |
| Kamas | 850 | 1050 | 1100 | 1300 | 500 | 500 |
| La Sal | 2500 | 2100 | 1900 | 2600 | 750 | 750 |
| Manti | 12000 | 9900 | 11700 | 12000 | 790 | 920 |
| Monroe | 1000-1400 | 1100 | 1100 | 1100 | 10 | 8 |
| Morgan-South Rich | 4200 | 6700 | 6760 | 5800 | 310 | 310 |
| Mt Dutton | 1500-2000 | 1400 | 1370 | 1450 | 30 | 75 |
| Nebo | 2200 | 1700 | 2400 | 2350 | 420 | 440 |
| Nine Mile, Anthro | 700 | 1100 | 1200 | 1100 | 700 | 250 |
| Nine Mile, Range Creek | 1800 | 2100 | 2200 | 2100 | 130 | 150 |
| North Slope, Summit | 300 | 750 | 750 | 750 | 225 | 425 |
| North Slope, Three Corners | 700 | 600 | 650 | 700 | _ | - |
| North Slope, West Daggett | 1300 | 1300 | 1200 | 1300 | 75 | 75 |
| Ogden | 2000 | 2200 | 1950 | 2100 | 250 | 300 |
| Oquirrh-Stansbury | 1650 | 800 | 1100 | 1100 | 60 | 40 |
| Panguitch Lake | 1100-1500 | 840 | 985 | 1100 | 25 | 25 |
| Paunsaugunt | 140 | 200 | 340 | 150 | 35 | 35 |
| Pine Valley | 50 | 50 | 50 | 50 | 30 | 25 |
| San Juan | 1300 | 1400 | 1300 | 1300 | 250 | 250 |
| Southwest Desert | 1050-1250 | 975 | 975 | 1000 | 155 | 105 |
| Wasatch Mtns, Avintaquin | 1800 | 2600 | 2600 | 2800 | 1975 | 2375 |
| Wasatch Mtns, Currant Creek | 3200 | 4000 | 4300 | 4400 | Included Above | Included Above |
| Wasatch Mtns, West | 3400 | 3500 | 3500 | 3500 | Included Above | Included Above |
| West Desert | 350 | 200 | 200 | 350 | 100 | 100 |
| Yellowstone | 3500 | 7400 | 7400 | 3000 | 625 | 350 |
| Zion | 300 | 800 | 630 | 600 | 225 | 200 |
| | Grand Total | 84365 | 82960 | 80600 | 10342 | 9966 |



2024 ANTLERLESS ELK HUNT RECOMMENDATIONS 1 OF 4

| | | | | | 2023 Permits | | | 2024 Permits | |
|----------------|------------------------------------|------------------|---------------------------|-----|-----------------|---------------|-----|-----------------|---------------|
| Hunt Number | Hunt Name | Weapon | 2024 Season Dates | Res | Non Res | 2023 Total | Res | Non Res | 2024 Total |
| EA1222 | Beaver, East | Any Legal Weapon | Nov 23 2024 - Dec 13 2024 | 27 | 3 | 30 | 27 | 3 | 30 |
| EA1223 | Beaver, East | Any Legal Weapon | Dec 14 2024 - Dec 28 2024 | 27 | 3 | 30 | 27 | 3 | 30 |
| EA1224 | Book Cliffs, Bitter Creek/South | Any Legal Weapon | Oct 05 2024 - Oct 17 2024 | 117 | 13 | 130 | 117 | 13 | 130 |
| EA1225 | Book Cliffs, Bitter Creek/South | Any Legal Weapon | Nov 18 2024 - Dec 15 2024 | 147 | 16 | 163 | 147 | 16 | 163 |
| EA1077 | Boulder-Circle Cliffs | Any Legal Weapon | Oct 07 2024 - Jan 10 2025 | 18 | 2 | 20 | 18 | 2 | 20 |
| EA1075 | Boulder East | Any Legal Weapon | Nov 21 2024 - Dec 31 2024 | 13 | 1 | 14 | 13 | 2 | 15 |
| EA1076 | Boulder West | Any Legal Weapon | Nov 21 2024 - Dec 31 2024 | 13 | 2 | 15 | 18 | 2 | 20 |
| EA1266 | Box Elder, Hansel Mtn | Any Legal Weapon | Aug 01 2024 - Jan 31 2025 | - | - | - | 18 | 2 | 20 |
| EA1203 | Box Elder, Pilot Mtn | Any Legal Weapon | Aug 01 2024 - Aug 16 2024 | 4 | 1 | 5 | 4 | 1 | 5 |
| EA1204 | Box Elder, Pilot Mtn | Any Legal Weapon | Oct 12 2024 - Nov 01 2024 | 4 | 1 | 5 | 4 | 1 | 5 |
| EA1242 | Buckskin Hills- Jensen | Any Legal Weapon | Dec 02 2024 - Dec 31 2024 | 90 | 10 | 100 | 90 | 10 | 100 |
| EA1243 | Buckskin Hills- Jensen | Any Legal Weapon | Jan 01 2025 - Jan 31 2025 | 90 | 10 | 100 | 90 | 10 | 100 |
| EA1267 | Cache | Any Legal Weapon | Oct 05 2024 - Oct 27 2024 | _ | - | - | 108 | 12 | 120 |
| EA1009 | Cache, East | Any Legal Weapon | _ | 360 | 40 | 400 | _ | - | - |
| EA1010 | Cache, Rich | Any Legal Weapon | Oct 05 2024 - Oct 27 2024 | 45 | 5 | 50 | 18 | 2 | 20 |
| EA1193 | Cache, Rich | Any Legal Weapon | Nov 16 2024 - Jan 15 2025 | 45 | 5 | 50 | 18 | 2 | 20 |
| EA1011 | Cache, Richards Hollow | Any Legal Weapon | Nov 16 2024 - Jan 15 2025 | 36 | 4 | 40 | 18 | 2 | 20 |
| EA1012 | Cache, Richmond Hyde Park | Any Legal Weapon | Aug 01 2024 - Dec 01 2024 | 4 | 1 | 5 | 9 | 1 | 10 |
| EA1194 | Cache, Richmond Hyde Park | Any Legal Weapon | - | 4 | 1 | 5 | _ | - | - |
| EA1205 | Cache, Richmond Hyde Park | Any Legal Weapon | - | 4 | 1 | 5 | _ | - | _ |
| EA1206 | Cache, Richmond Hyde Park | Any Legal Weapon | Dec 02 2024 - Jan 15 2025 | 4 | 1 | 5 | 9 | 1 | 10 |
| EA1013 | Central Manti | Any Legal Weapon | Oct 05 2024 - Oct 17 2024 | 36 | 4 | 40 | 54 | 6 | 60 |
| EA1026 | Chalk Creek | Any Legal Weapon | Nov 09 2024 - Jan 31 2025 | 315 | 35 | 350 | 315 | 35 | 350 |
| EA1089 | Diamond Mtn | Any Legal Weapon | Nov 02 2024 - Nov 10 2024 | 45 | 5 | 50 | 45 | 5 | 50 |
| EA1090 | Diamond Mtn | Any Legal Weapon | Nov 16 2024 - Nov 24 2024 | 45 | 5 | 50 | 45 | 5 | 50 |
| EA1091 | Diamond Mtn | Any Legal Weapon | _ | 45 | 5 | 50 | - | _ | _ |
| EA1236 | East Canyon | Any Legal Weapon | Dec 02 2024 - Jan 31 2025 | 324 | 36 | 360 | 270 | 30 | 300 |
| EA1015 | Ferron Canyon | Any Legal Weapon | Oct 05 2024 - Oct 17 2024 | 45 | 5 | 50 | 54 | 6 | 60 |



2024 ANTLERLESS ELK HUNT RECOMMENDATIONS 2 OF 4

| | | | | | 2023 Permits | | | 2024 Permits | ; |
|----------------|---------------------------------------|------------------|----------------------------|-----|-----------------|---------------|-----|-----------------|---------------|
| Hunt Number | Hunt Name | Weapon | 2024 Season Dates | Res | Non Res | 2023 Total | Res | Non Res | 2024 Total |
| EA1227 | Fillmore, Kanosh Valley | Any Legal Weapon | _ | 9 | 1 | 10 | - | - | - |
| EA1209 | Fillmore, Oak Creek LE | Any Legal Weapon | Nov 16 2024 - Jan 31 2025 | 45 | 5 | 50 | 45 | 5 | 50 |
| EA1030 | Fillmore, Pahvant | Any Legal Weapon | Nov 16 2024 - Dec 07 2024 | 27 | 3 | 30 | 45 | 5 | 50 |
| EA1031 | Fillmore, Pahvant | Any Legal Weapon | Dec 14 2024 - Jan 31 2025 | 27 | 3 | 30 | 45 | 5 | 50 |
| EA1078 | Fishlake/Thousand Lakes | Any Legal Weapon | Oct 05 2024 - Oct 17 2024 | 126 | 14 | 140 | 126 | 14 | 140 |
| EA1079 | Fishlake/Thousand Lakes East | Any Legal Weapon | Nov 23 2024 - Dec 31 2024 | 45 | 5 | 50 | 45 | 5 | 50 |
| EA1080 | Fishlake/Thousand Lakes West | Any Legal Weapon | Nov 23 2024 - Dec 31 2024 | 27 | 3 | 30 | 27 | 3 | 30 |
| EA1017 | Gordon Creek-Price Canyon | Any Legal Weapon | Nov 27 2024 - Jan 31 2025 | 36 | 4 | 40 | 63 | 7 | 70 |
| EA1018 | Horn Mtn | Any Legal Weapon | Nov 19 2024 - Dec 31 2024 | 36 | 4 | 40 | 45 | 5 | 50 |
| EA1033 | Kamas | Any Legal Weapon | Nov 09 2024 - Jan 31 2025 | 112 | 13 | 125 | 112 | 13 | 125 |
| EA2033 | Kamas | Archery | Aug 17 2024 - Sept 18 2024 | 225 | 25 | 250 | 225 | 25 | 250 |
| EA1035 | Kamas, Oakley | Any Legal Weapon | Nov 09 2024 - Jan 31 2025 | 112 | 13 | 125 | 112 | 13 | 125 |
| EA1037 | La Sal, Dolores Triangle | Any Legal Weapon | Dec 12 2024 - Jan 31 2025 | 45 | 5 | 50 | 45 | 5 | 50 |
| EA1038 | La Sal, La Sal Mtns | Any Legal Weapon | Oct 05 2024 - Oct 17 2024 | 270 | 30 | 300 | 270 | 30 | 300 |
| EA1039 | La Sal, La Sal Mtns | Any Legal Weapon | Nov 19 2024 - Dec 31 2024 | 225 | 25 | 250 | 225 | 25 | 250 |
| EA1237 | La Sal, La Sal Mtns- North | Any Legal Weapon | Nov 19 2024 - Dec 31 2024 | 135 | 15 | 150 | 135 | 15 | 150 |
| EA1020 | Mohrland-Stump Flat | Any Legal Weapon | Nov 27 2024 - Jan 31 2025 | 72 | 8 | 80 | 81 | 9 | 90 |
| EA1040 | Monroe, Koosharem Valley | Any Legal Weapon | Aug 01 2024 - Aug 15 2024 | 9 | 1 | 10 | 7 | 1 | 8 |
| EA1228 | Morgan-South Rich | Any Legal Weapon | Dec 02 2024 - Dec 22 2024 | 90 | 10 | 100 | 90 | 10 | 100 |
| EA1229 | Morgan-South Rich | Any Legal Weapon | Dec 23 2024 - Jan 31 2025 | 157 | 18 | 175 | 157 | 18 | 175 |
| EA1044 | Morgan-South Rich, South Rich | Any Legal Weapon | Dec 02 2024 - Jan 31 2025 | 31 | 4 | 35 | 31 | 4 | 35 |
| EA1207 | Moroni Hills | Any Legal Weapon | Aug 01 2024 - Aug 19 2024 | 18 | 2 | 20 | 9 | 1 | 10 |
| EA1226 | Moroni Hills | Any Legal Weapon | Sept 14 2024 - Oct 04 2024 | 18 | 2 | 20 | 9 | 1 | 10 |
| EA1094 | Mosby Mtn | Any Legal Weapon | Nov 09 2024 - Jan 05 2025 | 90 | 10 | 100 | 90 | 10 | 100 |
| EA1049 | Mt Dutton, Deep Creek | Any Legal Weapon | Dec 07 2024 - Dec 31 2024 | 27 | 3 | 30 | 67 | 8 | 75 |
| EA1021 | Nebo | Any Legal Weapon | Oct 05 2024 - Oct 17 2024 | 162 | 18 | 180 | 180 | 20 | 200 |
| EA1208 | Nebo | Any Legal Weapon | Nov 16 2024 - Jan 19 2025 | 180 | 20 | 200 | 198 | 22 | 220 |
| EA2034 | Nine Mile, Anthro | Archery | Aug 17 2024 - Sept 18 2024 | 180 | 20 | 200 | 180 | 20 | 200 |
| EA1052 | Nine Mile, Avintaquin- West Anthro | Any Legal Weapon | - | 225 | 25 | 250 | - | - | - |



2024 ANTLERLESS ELK HUNT RECOMMENDATIONS 3 OF 4

| | | | | | 2023 Permits | | | 2024 Permits | 5 |
|----------------|--|------------------|----------------------------|-----|-----------------|---------------|-----|-----------------|---------------|
| Hunt Number | Hunt Name | Weapon | 2024 Season Dates | Res | Non Res | 2023 Total | Res | Non Res | 2024 Total |
| EA1239 | Nine Mile, Range Creek | Any Legal Weapon | Oct 05 2024 - Oct 27 2024 | 27 | 3 | 30 | 27 | 3 | 30 |
| EA1240 | Nine Mile, Range Creek | Any Legal Weapon | Nov 27 2024 - Jan 31 2025 | 90 | 10 | 100 | 108 | 12 | 120 |
| EA1054 | Nine Mile, West Anthro | Any Legal Weapon | Dec 14 2024 - Dec 31 2024 | 225 | 25 | 250 | 45 | 5 | 50 |
| EA1022 | North Manti | Any Legal Weapon | Oct 05 2024 - Oct 17 2024 | 225 | 25 | 250 | 252 | 28 | 280 |
| EA1056 | North Slope, Greendale | Any Legal Weapon | Nov 18 2024 - Dec 31 2024 | 4 | 1 | 5 | 4 | 1 | 5 |
| EA1058 | North Slope, Henrys Fork-Burnt Fork | Any Legal Weapon | Nov 09 2024 - Jan 31 2025 | 135 | 15 | 150 | 135 | 15 | 150 |
| EA1196 | North Slope, Summit | Any Legal Weapon | Oct 05 2024 - Oct 27 2024 | 67 | 8 | 75 | 67 | 8 | 75 |
| EA1268 | North Slope, Summit | Archery | Aug 17 2024 - Sept 18 2024 | _ | _ | _ | 180 | 20 | 200 |
| EA1060 | North Slope, West Daggett | Muzzleloader | Oct 30 2024 - Nov 07 2024 | 18 | 2 | 20 | 18 | 2 | 20 |
| EA1061 | North Slope, West Daggett | Muzzleloader | Sept 25 2024 - Oct 03 2024 | 18 | 2 | 20 | 18 | 2 | 20 |
| EA1250 | North Slope, West Daggett | Any Legal Weapon | Oct 05 2024 - Oct 27 2024 | 27 | 3 | 30 | 27 | 3 | 30 |
| EA1063 | Ogden | Any Legal Weapon | Oct 05 2024 - Oct 27 2024 | 67 | 8 | 75 | 67 | 8 | 75 |
| EA1064 | Ogden | Any Legal Weapon | Nov 09 2024 - Dec 01 2024 | 67 | 8 | 75 | 45 | 5 | 50 |
| EA2035 | Ogden | Any Legal Weapon | - | 90 | 10 | 100 | - | - | - |
| EA1269 | Ogden (excludes Hyrum) | Any Legal Weapon | Dec 07 2024 - Jan 15 2025 | - | _ | - | 157 | 18 | 175 |
| EA2036 | Oquirrh-Stansbury, East | Any Legal Weapon | Nov 09 2024 - Jan 31 2025 | 54 | 6 | 60 | 36 | 4 | 40 |
| EA1069 | Panguitch Lake | Any Legal Weapon | Nov 23 2024 - Dec 01 2024 | 22 | 3 | 25 | 22 | 3 | 25 |
| EA1073 | Paunsaugunt | Any Legal Weapon | Nov 23 2024 - Dec 31 2024 | 18 | 2 | 20 | 18 | 2 | 20 |
| EA1187 | Paunsaugunt, Hatch Bench | Any Legal Weapon | Nov 23 2024 - Dec 31 2024 | 13 | 2 | 15 | 13 | 2 | 15 |
| EA1074 | Pine Valley | Any Legal Weapon | Oct 04 2024 - Oct 29 2024 | 4 | 1 | 5 | 4 | 1 | 5 |
| EA1254 | Pine Valley | Any Legal Weapon | Nov 11 2024 - Jan 10 2025 | 22 | 3 | 25 | 18 | 2 | 20 |
| EA1081 | San Juan | Any Legal Weapon | Oct 05 2024 - Oct 17 2024 | 112 | 13 | 125 | 112 | 13 | 125 |
| EA1082 | San Juan | Any Legal Weapon | Nov 19 2024 - Dec 31 2024 | 112 | 13 | 125 | 112 | 13 | 125 |
| EA1084 | San Rafael, North | Any Legal Weapon | Nov 09 2024 - Jan 31 2025 | 4 | 1 | 5 | 4 | 1 | 5 |
| EA1023 | South Manti | Any Legal Weapon | Oct 05 2024 - Oct 17 2024 | 63 | 7 | 70 | 90 | 10 | 100 |
| EA1024 | South Manti | Any Legal Weapon | Nov 19 2024 - Jan 31 2025 | 108 | 12 | 120 | 90 | 10 | 100 |
| EA1101 | Southwest Desert | Any Legal Weapon | Nov 20 2024 - Jan 10 2025 | 99 | 11 | 110 | 76 | 9 | 85 |
| EA1251 | Southwest Desert, Burbank/Garrison | Any Legal Weapon | Aug 01 2024 - Aug 15 2024 | 18 | 2 | 20 | 13 | 2 | 15 |
| EA1252 | Southwest Desert, Burbank/Garrison | Any Legal Weapon | Oct 07 2024 - Oct 30 2024 | 18 | 2 | 20 | 4 | 1 | 5 |



2024 ANTLERLESS ELK HUNT RECOMMENDATIONS 4 OF 4

| | | | | | 2023 Permits | | | 2024 Permits | . |
|----------------|---|------------------|----------------------------|------|-----------------|---------------|------|-----------------|---------------|
| Hunt Number | Hunt Name | Weapon | 2024 Season Dates | Res | Non Res | 2023 Total | Res | Non Res | 2024 Total |
| EA1253 | Southwest Desert, Desert Experimental Range | Any Legal Weapon | - | 4 | 1 | 5 | _ | - | - |
| EA1085 | Vernal/Bonanza | Archery | Aug 17 2024 - Sept 18 2024 | 90 | 10 | 100 | 90 | 10 | 100 |
| EA1087 | Vernal/Bonanza | Any Legal Weapon | Oct 05 2024 - Oct 18 2024 | 90 | 10 | 100 | 90 | 10 | 100 |
| EA2038 | Wasatch Mtns | Archery | Aug 17 2024 - Sept 06 2024 | 1080 | 120 | 1200 | 1080 | 120 | 1200 |
| EA1106 | Wasatch Mtns, Avintaquin | Any Legal Weapon | Jan 04 2025 - Jan 19 2025 | - | - | - | 180 | 20 | 200 |
| EA1217 | Wasatch Mtns, Avintaquin | Any Legal Weapon | Oct 05 2024 - Oct 17 2024 | 135 | 15 | 150 | 135 | 15 | 150 |
| EA1264 | Wasatch Mtns, Rabbit Gulch | Any Legal Weapon | Jan 18 2025 - Jan 26 2025 | - | - | - | 90 | 10 | 100 |
| EA1110 | Wasatch Mtns, Salt Lake | Any Legal Weapon | Nov 16 2024 - Jan 31 2025 | 40 | 5 | 45 | 40 | 5 | 45 |
| EA1265 | Wasatch Mtns, Tabby Mtn | Any Legal Weapon | Dec 21 2024 - Dec 31 2024 | - | - | - | 90 | 10 | 100 |
| EA1111 | Wasatch Mtns, Wallsburg | Any Legal Weapon | Nov 16 2024 - Dec 15 2024 | 31 | 4 | 35 | 31 | 4 | 35 |
| EA1112 | Wasatch Mtns, Wallsburg | Any Legal Weapon | Dec 21 2024 - Jan 31 2025 | 49 | 6 | 55 | 49 | 6 | 55 |
| EA1189 | Wasatch Mtns, West- Central | Muzzleloader | Nov 02 2024 - Nov 10 2024 | 382 | 43 | 425 | 382 | 43 | 425 |
| EA1113 | Wasatch Mtns, West Heber | Any Legal Weapon | Nov 16 2024 - Jan 31 2025 | 27 | 3 | 30 | 27 | 3 | 30 |
| EA1114 | Wasatch Mtns, West Timpanogos | Any Legal Weapon | Nov 16 2024 - Jan 31 2025 | 31 | 4 | 35 | 31 | 4 | 35 |
| EA1231 | West Desert, Tintic Valley | Any Legal Weapon | Nov 09 2024 - Jan 31 2025 | 90 | 10 | 100 | 90 | 10 | 100 |
| EA1025 | West Manti | Any Legal Weapon | Nov 21 2024 - Jan 31 2025 | 90 | 10 | 100 | 99 | 11 | 110 |
| EA1098 | Yellowstone | Any Legal Weapon | _ | 67 | 8 | 75 | - | - | - |
| EA1099 | Yellowstone | Any Legal Weapon | - | 67 | 8 | 75 | _ | _ | _ |
| EA1100 | Yellowstone | Any Legal Weapon | - | 67 | 8 | 75 | _ | _ | _ |
| EA1244 | Yellowstone | Any Legal Weapon | Oct 05 2024 - Oct 18 2024 | 135 | 15 | 150 | 90 | 10 | 100 |
| EA1245 | Yellowstone | Muzzleloader | Oct 30 2024 - Nov 07 2024 | 45 | 5 | 50 | 45 | 5 | 50 |
| EA2037 | Yellowstone | Archery | Aug 17 2024 - Sept 18 2024 | 180 | 20 | 200 | 180 | 20 | 200 |
| EA1116 | Zion | Any Legal Weapon | Oct 07 2024 - Oct 30 2024 | 22 | 3 | 25 | 18 | 2 | 20 |
| EA1117 | Zion | Any Legal Weapon | Nov 11 2024 - Jan 10 2025 | 180 | 20 | 200 | 162 | 18 | 180 |
| | | | Grand Total | 9297 | 1050 | 10347 | 8961 | 1010 | 9971 |



2024 PRIVATE-LANDS-ONLY ANTLERLESS ELK RECOMMENDATIONS

Antierless

| Antieriess Elk Hunts | | | | Permits | |
|-------------------------|--|------------------|---------------------------|---------|------|
| Hunt Number | Hunt Name | Weapon | 2024 Season Dates | 2023 | 2024 |
| EA2021 | Beaver, East | Any Legal Weapon | Aug 01 2024 - Jan 31 2025 | 30 | 30 |
| EA2026 | Box Elder, Hansel Mtn | Any Legal Weapon | Aug 01 2024 - Jan 31 2025 | 200 | 200 |
| EA2027 | Cache | Any Legal Weapon | Aug 01 2024 - Jan 31 2025 | 300 | 300 |
| EA2004 | Chalk Creek | Any Legal Weapon | Aug 01 2024 - Jan 31 2025 | 500 | 500 |
| EA2030 | Diamond Mtn | Any Legal Weapon | Aug 01 2024 - Jan 31 2025 | 400 | 400 |
| EA2003 | East Canyon | Any Legal Weapon | Aug 01 2024 - Jan 31 2025 | 500 | 500 |
| EA2039 | Fillmore, Pahvant | Any Legal Weapon | Aug 01 2024 - Jan 31 2025 | 100 | 150 |
| EA2040 | Kamas | Any Legal Weapon | Aug 01 2024 - Jan 31 2025 | 100 | 150 |
| EA2009 | La Sal, La Sal Mtns | Any Legal Weapon | Aug 01 2024 - Jan 31 2025 | 70 | 70 |
| EA2011 | Manti | Any Legal Weapon | Aug 01 2024 - Jan 31 2025 | 250 | 250 |
| EA2002 | Morgan-South Rich | Any Legal Weapon | Aug 01 2024 - Jan 31 2025 | 500 | 500 |
| EA2017 | Mt Dutton | Any Legal Weapon | Aug 01 2024 - Jan 31 2025 | 50 | 50 |
| EA2016 | Nebo | Any Legal Weapon | Aug 01 2024 - Jan 31 2025 | 250 | 250 |
| EA2008 | Nine Mile, Anthro-Myton Bench | Any Legal Weapon | Aug 01 2024 - Jan 31 2025 | 250 | 250 |
| EA2029 | Nine Mile, Range Creek | Any Legal Weapon | Aug 01 2024 - Jan 31 2025 | 100 | 120 |
| EA2005 | North Slope, West Daggett | Any Legal Weapon | Aug 01 2024 - Jan 31 2025 | 100 | 100 |
| EA2018 | Panguitch Lake | Any Legal Weapon | Aug 01 2024 - Jan 31 2025 | 50 | 50 |
| EA2015 | Paunsaugunt | Any Legal Weapon | Aug 01 2024 - Jan 31 2025 | 100 | 100 |
| EA2010 | San Juan | Any Legal Weapon | Aug 01 2024 - Jan 31 2025 | 50 | 50 |
| EA2028 | Vernal/Bonanza | Any Legal Weapon | Aug 01 2024 - Jan 31 2025 | 450 | 450 |
| EA2014 | Wasatch Mtns, Avintaquin- White River | Any Legal Weapon | Aug 01 2024 - Jan 31 2025 | 400 | 400 |
| EA2013 | Wasatch Mtns, Currant Creek | Any Legal Weapon | Aug 01 2024 - Jan 31 2025 | 2000 | 2000 |
| EA2012 | Wasatch Mtns, West | Any Legal Weapon | Aug 01 2024 - Jan 31 2025 | 400 | 400 |
| EA2019 | West Desert, Tintic Valley | Any Legal Weapon | Aug 01 2024 - Jan 31 2025 | 100 | 100 |
| EA2006 | Yellowstone | Any Legal Weapon | Aug 01 2024 - Jan 31 2025 | 2000 | 2000 |
| EA2020 | Zion | Any Legal Weapon | Aug 01 2024 - Jan 31 2025 | 260 | 285 |
| | | | Grand Total | 9510 | 9655 |



2024 ANTLERLESS ELK CONTROL UNIT RECOMMENDATIONS

| Hunt Name | |
|-------------------|--|
| Chalk Creek | |
| East Canyon | |
| Henry Mtns | |
| Kamas * | |
| Morgan-South Rich | |
| Ogden | |
| Pine Valley | |
| Zion | |
| | |

^{*} New this year



2024 DOE PRONHORN HUNT RECOMMENDATIONS

| | | | | | 2023 Permits | | | 2024 Permits | |
|----------------|---------------------------------------|------------------|---------------------------|-----|-----------------|---------------|-----|-----------------|---------------|
| Hunt Number | Hunt Name | Weapon | 2024 Season Dates | Res | Non Res | 2023 Total | Res | Non Res | 2024 Total |
| PD1012 | Box Elder, Promontory | Any Legal Weapon | Oct 05 2024 - Oct 27 2024 | 9 | 1 | 10 | 9 | 1 | 10 |
| PD1000 | Box Elder, Snowville | Any Legal Weapon | Nov 09 2024 - Dec 08 2024 | 18 | 2 | 20 | 36 | 4 | 40 |
| PD1017 | Box Elder, West | Any Legal Weapon | Oct 05 2024 - Oct 27 2024 | 9 | 1 | 10 | 31 | 4 | 35 |
| PD1034 | Fillmore, Oak Creek South | Any Legal Weapon | Aug 01 2024 - Aug 13 2024 | 22 | 3 | 25 | 22 | 3 | 25 |
| PD1035 | Fillmore, Oak Creek South | Any Legal Weapon | Nov 02 2024 - Nov 30 2024 | 22 | 3 | 25 | 22 | 3 | 25 |
| PD1043 | Nine Mile, Anthro- Pleasant Valley | Any Legal Weapon | Aug 01 2024 - Aug 16 2024 | 9 | 1 | 10 | 9 | 1 | 10 |
| PD1005 | North Slope, Summit | Any Legal Weapon | - | 4 | 1 | 5 | - | - | - |
| PD1037 | North Slope, Three Corners | Any Legal Weapon | - | 4 | 1 | 5 | _ | - | - |
| PD1038 | North Slope, West Daggett | Any Legal Weapon | - | 4 | 1 | 5 | _ | - | _ |
| PD1006 | Parker Mtn | Any Legal Weapon | Oct 12 2024 - Oct 20 2024 | - | - | - | 22 | 3 | 25 |
| PD1033 | Poison Springs Bench | Any Legal Weapon | Oct 05 2024 - Oct 27 2024 | 13 | 2 | 15 | 13 | 2 | 15 |
| PD1044 | Vernal-Ouray Valley | Any Legal Weapon | Oct 05 2024 - Oct 17 2024 | 22 | 3 | 25 | 22 | 3 | 25 |
| | | | Grand Total | 136 | 19 | 155 | 186 | 24 | 210 |



2024 ANTLERLESS MOOSE HUNT RECOMMENDATIONS

| Antlerless Moose Hunts | | | | | 2023 Permits | | | 2024 Permits | |
|--|------------------|----------------|-------------------------------|-----|-----------------|---------------|-----|-----------------|---------------|
| Hunt Name | Weapon | Hunt Number | 2024 Season Dates | Res | Non Res | 2023 Total | Res | Non Res | 2024 Total |
| East Canyon, Davis- North Salt Lake | Any Legal Weapon | MA1000 | - | 2 | 0 | 2 | - | - | - |
| Morgan-South Rich | Any Legal Weapon | MA1005 | Sept 21 2024 - Oct 20 2024 | 2 | 0 | 2 | 6 | 1 | 7 |
| Wasatch Mtns, West | Any Legal Weapon | MA1006 | Sept 21 2024 - Oct 20 2024 | 4 | 1 | 5 | 4 | 1 | 5 |
| | | | Grand Total | 8 | 1 | 9 | 10 | 2 | 12 |



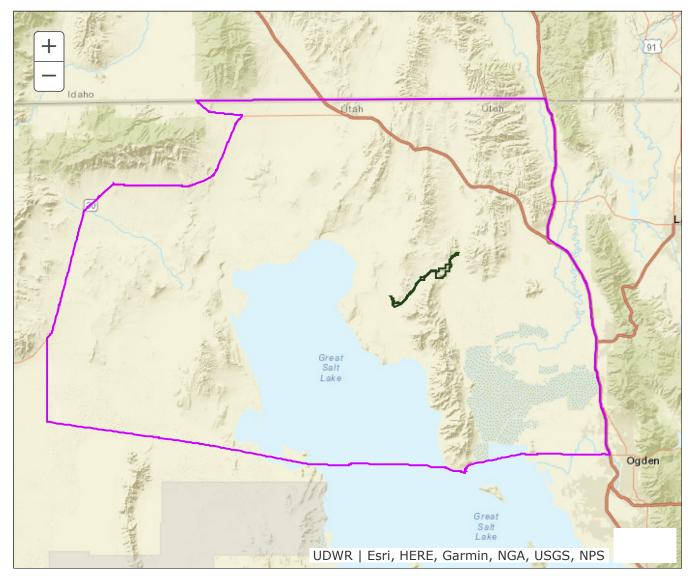
2024 EWE ROCKY MOUNTAIN BIGHORN SHEEP HUNT RECOMMENDATIONS

| | | | | | 2023 Permits | | | 2024 Permits | |
|-----------------------------|------------------|----------------|--------------------------------|-----|-----------------|---------------|-----|-----------------|---------------|
| Hunt Name | Weapon | Hunt Number | 2024 Season Dates | Res | Non Res | 2023 Total | Res | Non Res | 2024 Total |
| Box Elder, Newfoundland Mtn | Any Legal Weapon | RE1000 | Sept 09 2024 - Sept 17 2024 | 4 | 1 | 5 | 4 | 1 | 5 |
| | | | Grand Total | 4 | 1 | 5 | 4 | 1 | 5 |



UNIT Box Elder, Hansel Mtn

SPECIES Elk

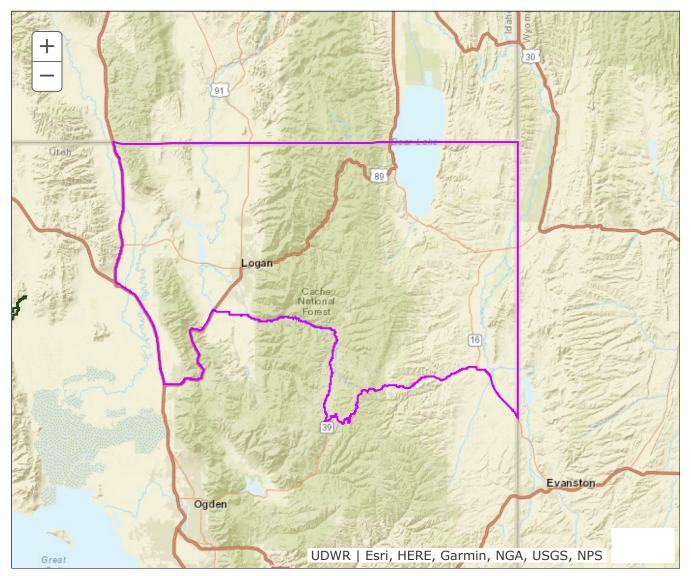


Updated Boundary: Box Elder and Weber counties—Boundary begins at 12th Street and I-15 in Ogden; north on I-15 to the Utah/Idaho state line; west on this state line to SR-42; southeast on SR-42 to SR-30; southwest on SR-30 to township line of R15W and R16W; due south on this line to Union Pacific railroad tracks; east on these tracks(causeway) to 12th Street; east on this street to I-15 in Ogden. This hunt is comprised of all or largely private property. Hunters should acquire written permission from the landowner before applying for this hunt. Excludes all CWMUs. USGS 1:100,000 Maps: Grouse Creek, Promontory Point, Tremonton. Boundary questions: Call Ogden office, 801-476-2740.



UNIT Cache

SPECIES Elk

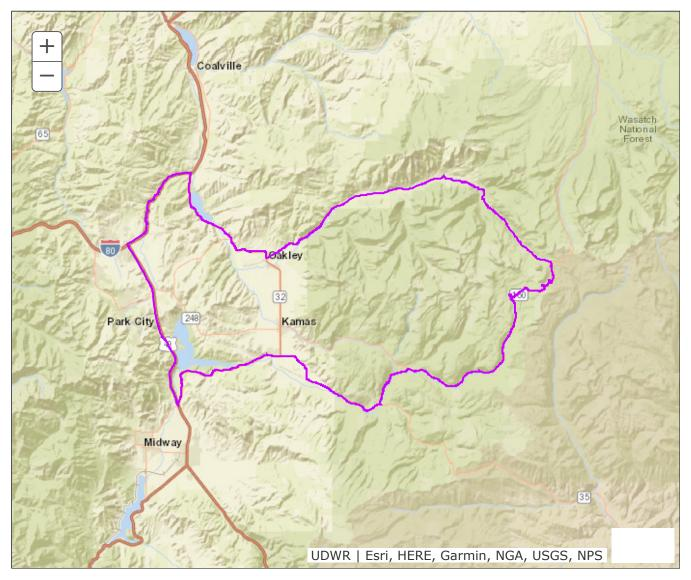


Updated Boundary: Box Elder, Cache, Rich and Weber counties—Boundary begins at I-15 and the Utah-Idaho state line; south on I-15 to US-91; east on US-91 to US-89/91; north on US-89/91 to SR-101; east on SR-101 to Hardware Ranch and USFS Road 054 (Ant Flat road); south on USFS Road 054 to SR-39; east on SR-39 to SR-16 in Woodruff; southeast on SR-16 to the Utah-Wyoming state line; north along this state line to the Utah-Idaho state line; west along this state line to I-15. Excludes all CWMUs. USGS 1:100,000 Maps: Tremonton, Logan, Ogden. Boundary guestions? Call the Ogden office, 801-476-2740.



UNIT Kamas

SPECIES Elk

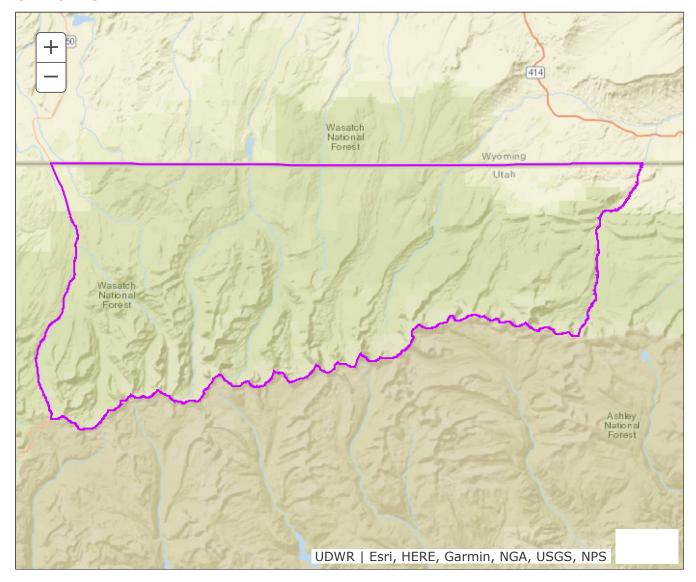


Updated Boundary: Summit and Wasatch counties—Boundary begins at I-80 and SR-32 at Wanship; south on SR-32 to Oakley and the Weber Canyon road (CR-2596); east on this road to Holiday Park and the Weber River Trail; east on this trail to SR-150 near Pass Lake; south and west on SR-150 to North Fork Provo River; south along this river to the Provo River; south along this river to SR-35; west on SR-35 to Francis and SR-32; west on SR-32 to US-40; north on US-40 to I-80; north on I-80 to SR-32 at Wanship. Excludes all CWMUs. USGS 1:100,000 Maps: Kings Peak, Salt Lake City. Boundary questions? Call the Ogden office, 801-476-2740.



UNIT North Slope, Summit

SPECIES Elk

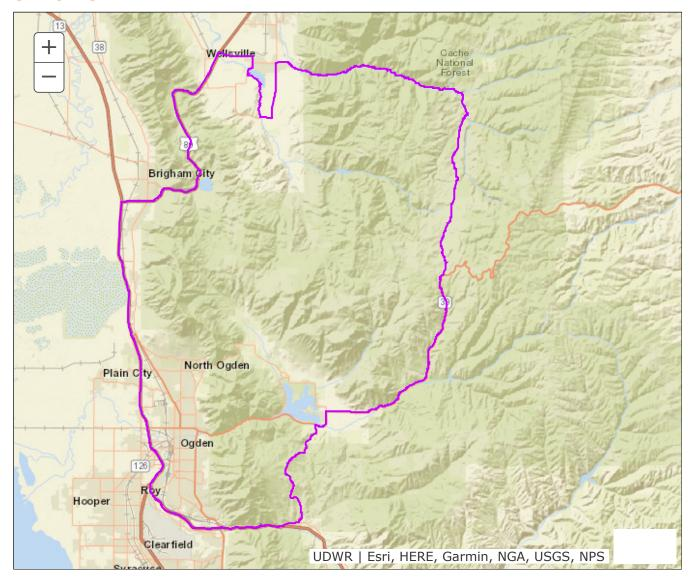


Updated Boundary: Summit County--Boundary begins at the Utah-Wyoming state line and SR-150; south on SR-150 to the Summit-Duchesne county line at Hayden Pass; east on this county line to the head of Burnt Fork drainage bottom(Divide Pass/Island Lake); north along this drainage bottom to the Utah-Wyoming state line; west on this state line to SR-150. Excludes all CWMUs. USGS 1:100,000 Maps: Kings Peak. Boundary questions? Call Ogden office, 801-476-2740.



UNIT Ogden (excludes Hyrum)

SPECIES Elk

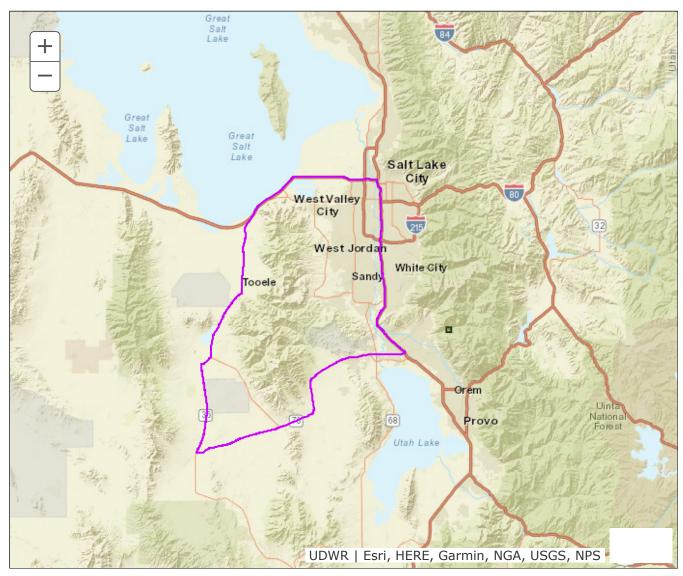


Updated Boundary: Box Elder, Cache, Morgan and Weber counties—Boundary begins at US-91 and SR-101 west of Hyrum; east on SR-101 to Hardware Ranch and USFS Road 054 (Ant Flat Road); south on this road to SR-39; southwest on SR-39 to SR-167 (Trappers Loop Road); south on SR-167 to I-84 (Exit 92); west on I-84 to I-15; north on I-15 to US-91; northeast on US-91 to SR-101 west of Hyrum. This hunt is comprised of all or largely private property. Excludes all CWMUs. USGS 1:100,000 Maps: Logan, Ogden, Promontory Point. Boundary questions? Call the Ogden office, 801-476-2740.



UNIT Oquirrh-Stansbury, East

SPECIES Elk

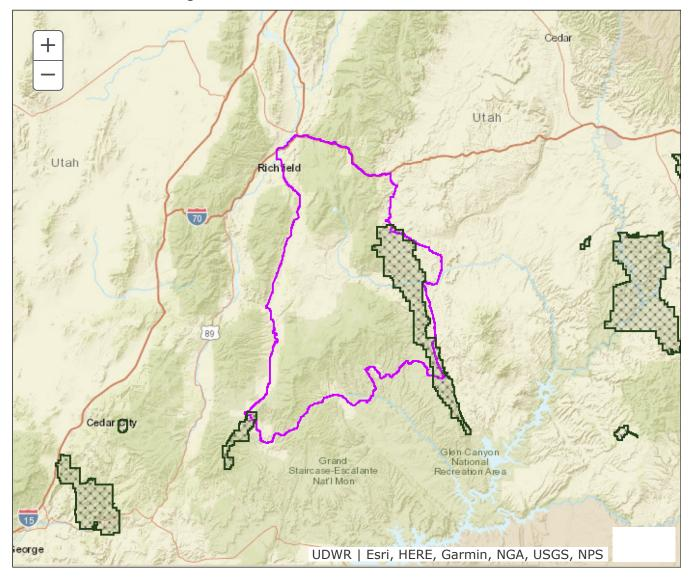


Updated Boundary: Salt Lake, Tooele and Utah counties--Boundary begins at I-15 and I-80 in Salt Lake City; south on I-15 to SR-73; west on SR-73 to Pony Express Road; west on this road to Faust Junction and SR-36; north on SR-36 to I-80; east on I-80 to I-15. The Pine Springs Conservation Wildlife Management Area is closed to motorized travel year-round. Excludes all CWMUs. USGS 1:100,000 Maps: Provo, Rush Valley, Salt Lake City, Tooele. Boundary questions? Call the Springville office, (801) 491-5678.



UNIT Plateau- Parker Mtn

SPECIES Pronghorn

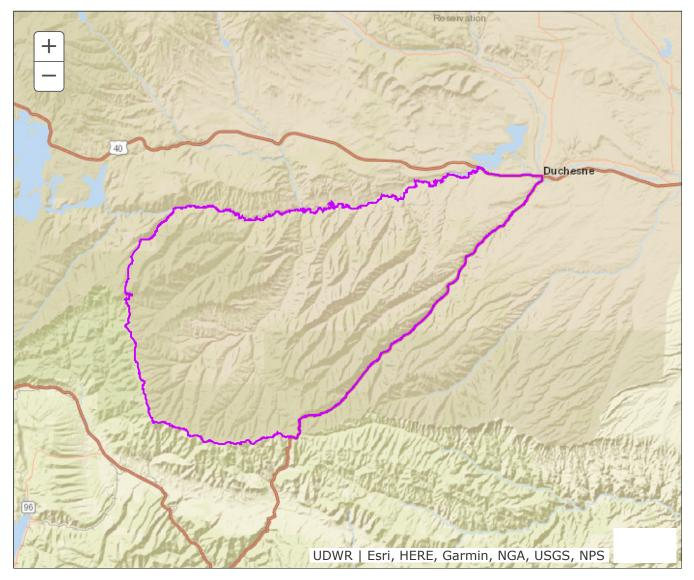


Updated Boundary: Garfield, Piute, Sevier and Wayne counties—Boundary begins at I-70 and US-89 north of Sigurd south on US-89 to SR-24 south on SR-24 to SR-62 south on SR-62 to SR-22 south on SR-22 to the Widtsoe-Antimony road south on the Widtsoe-Antimony road to SR-12 east on SR-12 to the Burr Trail at Boulder east on the Burr Trail to the Notom road north on the Notom road to SR-24 east on SR-24 to the Caineville Wash road north along the Caineville Wash road to the Cathedral Valley road west on the Cathedral Valley road to Rock Springs Bench and the Last Chance Desert road north on the Last Chance Desert road to the Blue Flats road north and east on the Blue Flats road to the Willow Springs road north on the Willow Springs road towards Windy Peak and the Windy Peak road west on the Windy Peak road to SR-72 north on SR-72 to I-70 west on I-70 to US-89 north of Sigurd. EXCLUDES ALL NATIONAL PARKS. USGS 1:100,000 Maps: Loa, Salina, Escalante. Boundary questions? Call the Cedar City office, 435-865-6100.



UNIT Wasatch Mtns, Avintaquin A

SPECIES Elk

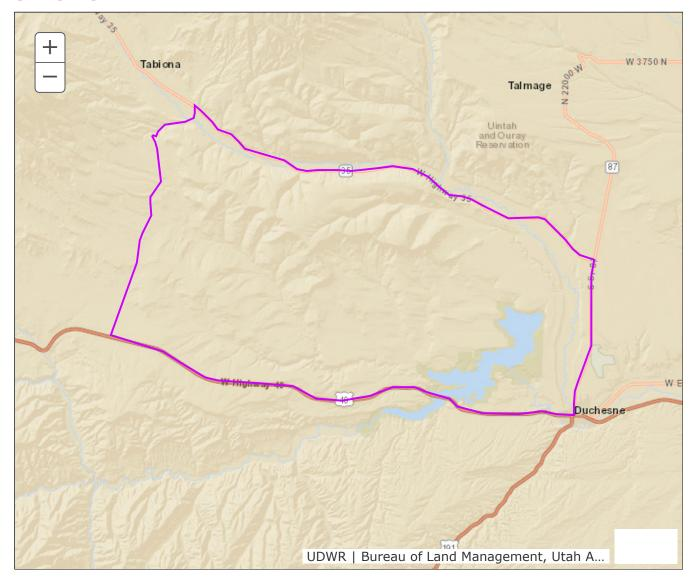


Updated Boundary: Carbon, Duchesne, Utah and Wasatch counties—Boundary begins at the Strawberry River and Beaver Creek; southwest along Beaver Creek to Big Beaver Spring and USFS Road 081 (Reservation Ridge Road); east on this road to US-191; north on US-191 to Duchesne and the Strawberry River; west along this river to Beaver Creek. EXCLUDES ALL NATIVE AMERICAN TRUST LANDS WITHIN THIS BOUNDARY. Excludes all CWMUs. USGS 1:100,000 Maps: Duchesne, Nephi, Provo. Boundary questions? Call Vernal office, 435-781-9453.



UNIT Wasatch Mtns, Rabbit Gulch

SPECIES EIK

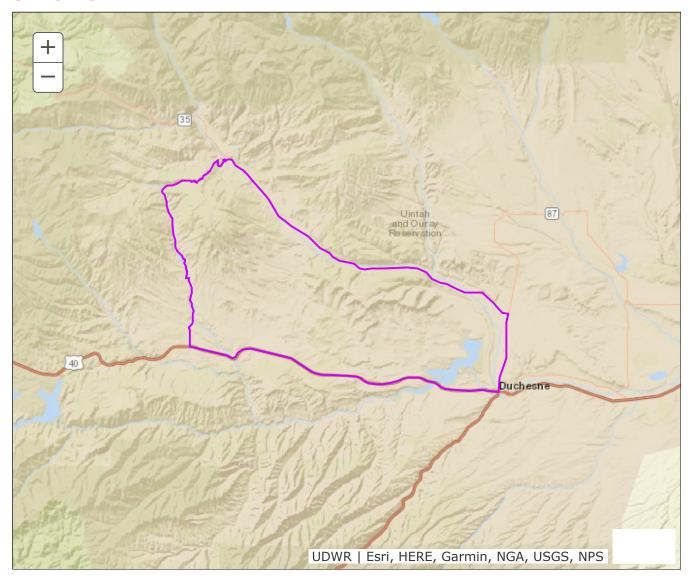


Updated Boundary: Duchesne County—Boundary begins SR-87 and US-40 in Duchesne; north on SR-87 to SR-35; northwest on SR-35 to SR-208 near Tabiona; south along SR-208 to US-40; east on US-40 to SR-87 in Duchesne. EXCLUDES ALL NATIVE AMERICAN TRUST LANDS WITHIN THIS BOUNDARY.




UNIT Wasatch Mtns, Tabby Mtn

SPECIES EIK



Updated Boundary: Duchesne County—Boundary begins SR-87 and US-40 in Duchesne; north on SR-87 to SR-35; northwest on SR-35 to county road #1 (Tabby Swale/Red Creek road) near Hanna; west and south this road to US-40 at Fruitland; east on US-40 to SR-87 in Duchesne. EXCLUDES ALL NATIVE AMERICAN TRUST LANDS WITHIN THIS BOUNDARY.



State of Utah

DEPARTMENT OF NATURAL RESOURCES

JOEL FERRY
Executive Director

Division of Wildlife Resources

J. SHIRLEY Division Director

MEMORANDUM

Date: March 28, 2024

To: Wildlife Board and Regional Advisory Council Members From: Rusty Robinson, Once-in-a-lifetime Species Coordinator

Subject: Shed Antler Gathering Recommendations and Big Game Rule Changes

In 2023, a shed antler gathering committee was formed to address concerns regarding shed antler gathering in Utah. The committee met three times and made several recommendations to the DWR. Some adopted recommendations were incorporated into H.B. 382 - Wildlife Amendments to be codified May 1, 2024, and some require changes to the big game rule (R657-5).

This memorandum outlines recommended adjustments to the current shed antler and shed horn gathering regulations with the associated rule changes highlighted on the attached red-line document. We are also recommending other rule changes to aid in law enforcement, streamline processes, and add clarity to existing rules.

Antler Gathering Recommendations and associated rule changes:

- 1) Seasonal Closure Recommendations
 - We are recommending no closure or shed antler season for residents. Residents may gather antlers year-round.
 - We are recommending a nonresident season of May 1 December 31.
- 2) Ethics Course Requirement
 - Both residents and nonresidents are still required to complete the antler gathering ethics course annually with a recommended date requirement change of January 1 and May 31.
- 3) Emergency Closure Provisions
 - We are recommending that emergency shed antler gathering closures be triggered by winter feeding (when supplemental feeding is required by policy). The closure would be statewide.
 - We are recommending that exceptions be applied if shed antlers interfere with normal agricultural operations on private land.
- 4) Regulatory Adjustments and Clarification for Commercial Antler Markets
 - We are recommending a definition of "commercial antler buyer" in rule.
 - We are recommending a certificate of registration be required for commercial antler buyers.

- We are recommending clarifications regarding the legality of antler markets, including commercial dog chews, jewelry, antler crafts, etc.
- 5) Other Recommended Changes to the Big Game Rule
 - Night Vision Devices: The language will change from "unlawful to use" to "unlawful to possess" while taking or locating big game from July 31 to December 31, to enhance enforceability.
 - Improved Airstrips: The requirement for taking off and landing only on improved airstrips will be removed, maintaining other provisions that limit hunting from an aircraft.
 - Bighorn Sheep Plug: The requirement to plug bighorn sheep will be removed, simplifying the process, and data can still be collected electronically.
 - Management and Cactus Bucks: The requirement for hunters to check in management bucks and cactus bucks will be eliminated, simplifying the process, and data can still be collected electronically.
 - Grammar/spelling Cleanup: Correct typos and errors as needed for clarification.



R657. Natural Resources, Wildlife Resources.

R657-5. Taking Big Game.

R657-5-1. Purpose and Authority.

- (1) Under authority of Sections 23A-2-304 and 23A-2-305, the Wildlife Board has established:
- (a) this rule for taking deer, elk, pronghorn, moose, bison, bighorn sheep, and Rocky Mountain goat.
- (b) appropriate weapons or devices to take big game and restrictions to weapons or devices to take big game.
- (2) Specific dates, areas, methods of take, requirements, and other administrative details which may change annually are published in the guidebook of the Wildlife Board for taking big game.

R657-5-2. Definitions.

- (1) Terms used in this rule are defined in Section 23A-1-101.
- (2) In addition:
- (a) "Antlerless deer" means a deer without antlers or with antlers five inches or shorter.
- (b) "Antlerless elk" means an elk without antlers or with antlers five inches or shorter.
- (c) "Antlerless elk control permit" means a permit allowing an individual to harvest an antlerless elk on an antlerless elk control unit.
 - (d) "Antlerless moose" means a moose with antlers shorter than its ears.
 - (e) "Arrow quiver" means a portable arrow case that completely encases all edges of the broadheads.
 - (f) "Buck deer" means a deer with antlers longer than five inches.
 - (g) "Buck pronghorn" means a pronghorn with horns longer than five inches.
 - (h) "Bull elk" means an elk with antlers longer than five inches.

(i)

- (i) "Commercial Antler Buyer" means an individual or entity that buys antlers or horns for the purpose of reselling for financial gain.
 - (i) "Bull moose" means a moose with antlers longer than its ears.
 - ([i]k) "Cow bison" means a female bison.
 - [k] "Doe pronghorn" means a pronghorn without horns or with horns five inches or shorter.
- ([1]m) "Draw-lock" means a mechanical device used to hold and support the draw weight of a conventional or compound bow at any increment of draw until released by the archer using a trigger mechanism and safety attached to the device.
- ([m]n) "Drone" means an autonomously controlled, aerial vehicle of any size or configuration that is capable of controlled flight without a human pilot aboard.
- ([n]o)(i) "Night Vision Device" means any device that enhances visible or non-visible light, including: night vision, thermal imaging, infrared imaging, or electronics that enhance the visible or non-visible light spectrum.
 - (ii) "Night Vision Device" does not include trail cameras as defined in Subsection (x).
 - ([e]p) "Ewe" means a female bighorn sheep or any bighorn sheep younger than one year of age.
 - ([p]g) "Hunter's choice" means either sex may be taken.
- ([q]r) "Immediate family member" means the landowner's or lessee's spouse, child, son-in-law, daughter-in-law, father, mother, father-in-law, mother-in-law, brother, sister, brother-in-law, sister-in-law, stepchild, grandfather, and grandmother.
- ([F]s) "Limited entry hunt" means any hunt published in the hunt tables of the guidebook of the Wildlife Board for taking big game, which is identified as limited entry and does not include general or once-in-a-lifetime hunts.
- ([s]t) "Limited entry permit" means any permit obtained for a limited entry hunt by any means, including conservation permits, wildlife expo permits, sportsman permits, cooperative wildlife management unit permits and limited entry landowner permits.
- ([‡]u) "Once-in-a-lifetime hunt" means any hunt published in the hunt tables of the guidebook of the Wildlife Board for taking big game, which is identified as once-in-a-lifetime, and does not include general or limited entry hunts.
- $([\underline{u}]\underline{v})$ "Once-in-a-lifetime permit" means any permit obtained for a once-in-a-lifetime hunt by any means, including conservation permits, wildlife expo permits, sportsman permits, cooperative wildlife management unit permits and limited entry landowner permits.
 - ([v]w) "Ram" means a male desert bighorn sheep or Rocky Mountain bighorn sheep older than one year of age.
 - (x) "Shed antler" means an antler that:
 - (a) has been dropped naturally from a big game animal as part of the big game animal's annual life cycle; and
- (b) has a rounded base commonly known as the antler button or burr attached which signifies a natural life cycle process.
 - (y) "Shed horn" means:
 - (a) the sheath from a pronghorn that has been dropped naturally as part of the animal's annual life cycle; or
 - (b) a bighorn sheep, mountain goat, or bison horn naturally detached from the horn core.
- (z) "Spike bull" means a bull elk which has at least one antler beam with no branching above the ears. Branched means a projection on an antler longer than one inch, measured from its base to its tip.
- ([*]aa) "Stalking" means when game has been located and the hunter engages in deliberate movements, on foot, in an effort to harvest the located game.

([y]bb) "Trail camera" means a device that is not held or manually operated by a person and is capable of capturing images, video, or location data of wildlife using heat, or motion to trigger the device.

R657-5-7. Prohibited Weapons and Devices.

- (1) A person may not use any weapon or device to take big game other than those expressly permitted in this rule.
- (2) A person may not use the following prohibited weapons or devices to take big game:
- (a) a firearm capable of being fired fully automatic;
- (b) any light enhancement device or aiming device that casts a visible beam of light;
- (c) a firearm equipped with a computerized targeting system that marks a target, calculates a firing solution and automatically discharges the firearm at a point calculated most likely to hit the acquired target; or
 - (d) a projectile for which the path can be altered or electronically tracked after it is sent in motion.
- (3) Nothing in this section shall be construed as prohibiting laser range finding devices or illuminated sight pins for archery equipment.
 - (4) The following restrictions are placed on the use of specialized hunting technologies and equipment.
- (a) A person may not [use] possess any night vision device[to locate], or [attempt]a device capable of night vision, while taking, locating, or attempting to locate [a] any big game animal between July 31 and [January] December 31;
 - (b) A person may not:
 - (i) place, maintain, or use a trail camera as prohibited in Section 23A-5-307;
- (ii) engage in the sale or purchase of trail camera or other non-handheld device media, including images, video, location, time or date data to take, aid in the take or attempted take of big game; or
- (iii) engage in the storage and sale or purchase of stored media, including images, video, location, time, or date data to take, aid in the take or attempted take of big game.
 - (c) A person may not:
- (i) use visual enhancement technology, such as nanotechnology, except for basic [devises]devices used solely for magnification;
 - (ii) use pattern recognition technology, such as artificial intelligence;
 - (iii) use live feed aerial imagery; or
 - (iv) use electronically amplified calls or sounds.

R657-5-14. Use of Vehicle or Aircraft.

- (1)(a) A person may not use an airplane, drone, or any other airborne vehicle or device, or any motorized terrestrial or aquatic vehicle, including snowmobiles and other recreational vehicles, except a vessel as provided in Subsection (c), to take protected wildlife.
- (b) A person may not take protected wildlife being chased, harmed, harassed, rallied, herded, flushed, pursued or moved by any vehicle, device, or conveyance listed in Subsection (a).
 - (c) Big game may be taken from a vessel provided:
 - (i) the motor of a motorboat has been completely shut off;
 - (ii) the sails of a sailboat have been furled; and
 - (iii) the vessel's progress caused by the motor or sail has ceased.
- (2) A person may not use any type of aircraft, drone, or other airborne vehicle or device between July 31 and January 31 to locate, or attempt to observe or locate any protected wildlife.
- [(3)(a) This section does not apply to the operation of an aircraft, drone, or other airborne vehicle or device used for the purposes of transporting hunters, equipment, or legally harvested wildlife, provided the aircraft takes off and lands only from an improved airstrip, where there is no attempt or intent to locate protected wildlife.]
 - [b] Hunters that are transported by aircraft into an area may not hunt protected wildlife until the following day.
- [(e) For the purposes of this section, "improved airstrip" means a take-off and landing area with a graded or otherwise mechanically improved surface free of barriers or other hazards that is traditionally used by pilots for the purposes of air travel.]

R657-5-20. Purchasing or Selling Big Game or its Parts.

- (1) A person may only purchase, sell, offer or possess for sale, barter, exchange or trade any big game or its parts as follows:
- (a) antlers, heads and horns of legally taken big game may be purchased or sold only on the dates published in the guidebook of the Wildlife Board for taking big game;
- (b) untanned hides of legally taken big game may be purchased or sold only on the dates published in the guidebook of the Wildlife Board for taking big game;
 - (c) tanned hides of legally taken big game may be purchased or sold at any time; and
 - (d) legally obtained shed antlers and horns may be purchased or sold at any time in a whole or altered state.
 - (e) a Certificate of Registration is required for commercial antler buyers.
- (2)(a) Protected wildlife that is obtained by the division by any means may be sold or donated at any time by the division or its agent.
- (b) A person may purchase or receive protected wildlife from the division, which is sold or donated in accordance with Subsection (2)(a), at any time.

- (3) A person selling or purchasing antlers, heads, horns or untanned hides shall keep transaction records stating:
- (a) the name and address of the person who harvested the animal;
- (b) the transaction date; and
- (c) the permit number of the person who harvested the animal.
- (4) Subsection (3) does not apply to scouting programs or other charitable organizations using untanned hides.

R657-5-21. Possession of Antlers and Horns.

- (1) A person may possess antlers or horns or parts of antlers or horns only from:
- (a) lawfully harvested big game;
- (b) antlers or horns lawfully obtained as provided in Section R657-5-20; or
- (c) shed antlers or shed horns.
- (2)(a) A person may gather shed antlers or shed horns or parts of shed antlers or shed horns [at any time. An authorization is required to gather shed antlers or shed horns or parts of shed antlers or shed horns during the shed antler and shed horn season]only on the dates published in the guidebook of the Wildlife Board for taking big game.
- (b) A person must complete a wildlife harassment and habitat destruction prevention course annually to obtain the required authorization to gather shed antlers during the antler gathering season.
 - ([3) "Shed antler" means an antler which:
 - (a) has been dropped naturally from a big game animal as part of its annual life cycle; and
 - (b) has a rounded base commonly known as the antier button or burr attached which signifies a natural life cycle process.
- [(4) "Shed horn" means the sheath from the horn of a pronghorn that has been dropped naturally as part of its annual life cycle. No other big game species shed their horns naturally.]c) During winter conditions in which winter deer feeding triggers are met in accordance with the Emergency Big Game Winter Feeding Policy, a statewide emergency shed antler and shed horn gathering closure will be implemented.
 - (d) Shed antlers or shed horns may be collected if interfering with normal agricultural practices on private property.

R657-5-40. Desert Bighorn and Rocky Mountain Bighorn Sheep Ram Hunts.

- (1) To hunt a ram desert bighorn sheep or a ram Rocky Mountain bighorn sheep, a hunter must obtain the respective permit.
- (2)(a) A person who has obtained a ram desert bighorn sheep <u>permit</u> may not obtain any other desert bighorn sheep <u>permit</u> or hunt during any other desert bighorn sheep.
- (b) A person who has obtained a ram Rocky Mountain bighorn sheep permit may not obtain any other Rocky Mountain bighorn sheep permit or hunt any other Rocky Mountain bighorn sheep.
- (3) Ram desert bighorn sheep and ram Rocky Mountain bighorn sheep permits are considered separate once-in-a-lifetime hunting opportunities.
- (4)(a) A ram desert bighorn sheep permit allows a person to take one desert bighorn ram within the area, during the seasons, and using the weapon type prescribed by the Wildlife Board.
- (b) A ram Rocky Mountain sheep permit allows a person to take one Rocky Mountain bighorn ram within the area, during the seasons, and using the weapon type prescribed by the Wildlife Board.
- [(5) Successful hunters must deliver the horns of the bighorn sheep to a division office within 72 hours of leaving the hunting area. A numbered seal will be permanently affixed to the horn indicating legal harvest.]
- ([6]5)(a) A person who has obtained a desert bighorn sheep or Rocky Mountain bighorn sheep permit must report hunt information within 30 calendar days after the end of the hunting season, whether the permit holder was successful or unsuccessful in harvesting a desert bighorn sheep or Rocky Mountain bighorn sheep.
- (b) Desert bighorn sheep or Rocky Mountain bighorn sheep permit holders must report hunt information by telephone, or through the division's website.
- (c) A person who fails to comply with the requirement in Subsection (a) shall be ineligible to apply for any once-in-a-lifetime, premium limited entry, limited entry, or cooperative wildlife management unit permit or bonus point in the following year.
 - (d) Late questionnaires may be accepted pursuant to Subsection R657-42-9(2).

R657-5-45. Management Buck Deer Hunt.

- (1) For the purposes of this section "management buck" means any buck deer with three points or less on at least one antler above and including the first fork in the antler. A point means a projection longer than one inch, measured from its base to its tip. The eye guard is not counted as a point.
 - (2) Management buck deer permits shall be distributed pursuant to Rule R657-62.
- (3) Management buck deer permit holders may take one management buck deer during the season, in the area and with the weapon type specified on the permit. Management buck deer hunting seasons, areas, and weapon types are published in the guidebook of the Wildlife Board for taking big game.
- (4)(a) A person who has obtained a management buck deer permit must report hunt information within 30 calendar days after the end of the hunting season, whether the permit holder was successful or unsuccessful in harvesting a management buck deer.

- (b) Management buck deer permit holders must report hunt information by telephone, or through the division's website.
- [(5)(a) Management buck deer permit holders who successfully harvest a management buck deer, as defined in Subsection (1)(a) must have their animal inspected by the division.
- (b) Successful hunters must deliver the head and antlers of the deer they harvest to a division office for inspection within 72 hours after the date of kill.
- ([6]5) Management buck deer permit holders may not retain possession of any harvested buck deer that fails to satisfy the definition requirements in Subsection (1)(a).
- ([7]6) A person who has obtained a management buck deer permit may not hunt during any other deer hunt or obtain any other deer permit, except as provided in Section R657-5-27.

R657-5-46. Cactus Buck Deer Hunt.

- (1) For the purposes of this section "cactus buck" means a buck deer with velvet covering at least 50% of the antlers during the season dates established by the Wildlife Board for a cactus buck deer hunt.
- (2)(a) Cactus buck deer permit holders may take one cactus buck deer during the season, in the area, and with the weapon type specified on the permit.
- (b) Cactus buck deer hunting seasons, areas, and weapon types are published in the guidebooks of the Wildlife Board for taking big game.
- (3)(a) A person who has obtained a cactus buck deer permit must report hunt information within 30 calendar days after the end of the hunting season, regardless of whether the permit holder was successful or unsuccessful in harvesting a cactus buck
 - (b) Cactus buck deer permit holders must report hunt information by telephone, or through the division's website.

- ([a]4) Cactus buck deer permit holders [who successfully harvest a cactus buck deer, as defined in Subsection (1)(a), e their animal inspected by the division.
- (b) Successful hunters must deliver the head and antlers of the deer they harvest to a division office for inspection
- within 72 hours after the date of harvest.]
 [______(5) Cactus buck deer permit holders | may not retain possession of any harvested buck deer that fails to satisfy the definition requirements in Subsection (1).
- ([6]5) A person who has obtained a cactus buck deer permit may not hunt during any other deer hunt or obtain any other deer permit, except as provided in Section R657-5-27.

KEY: wildlife, game laws, big game seasons Date of Last Change: February 7 2024 Notice of Continuation: September 8, 2020

Authorizing, and Implemented or Interpreted Law: 23A-2-304; 23A-2-305; 23A-11-201; 23A-11-202



State of Utah

DEPARTMENT OF NATURAL RESOURCES

JOEL FERRY
Executive Director

Division of Wildlife Resources

J. SHIRLEY
Division Director

MEMORANDUM

TO: Wildlife Board and Regional Advisory Council Members

FROM: Chad Wilson, Private Lands/Public Wildlife Coordinator

DATE: March 26, 2024

SUBJECT: 2024 Cooperative Wildlife Management Unit (CWMU) permit

recommendations

The following is a summary of the 2024 CWMU recommendations for antlerless permits/vouchers. There are three types of applications the DWR receives for CWMUs: new, renewal, and change applications.

- The DWR received antlerless CWMU applications for 2023 and recommends approving all of them.
 - 44 renewal applications
 - 1 change applications
 - 1 new application
- The following table summarizes the permits we are recommending be approved by the Wildlife Board for 2024:

| Species | Private | Public |
|-----------------|---------|--------|
| Antlerless elk | 111 | 1,180 |
| Doe pronghorn | 25 | 38 |
| Antlerless deer | 2 | 33 |
| Totals | 147 | 1,251 |

CW



| Region | сwми | Species | Sex | First Year | Rec Private | Rec Public | Rec Hunt Date | Rec Ratio | COR Type | Acres Private | Acres Public | Unit | County |
|---------------------|---|-------------------------------|--------------------------|----------------------|----------------|---------------|--------------------------------|--------------------|--------------------|------------------|-----------------|------------|----------------------|
| CRO | Westlake | Pronghorn | 2 Doe | 2024 | 4 | 6 | 09/01 - 10/31 | 40:60 | Renewal | 18717.37 | 0 | 19A | Utah |
| NRO | Junction Valley | Deer | 2 Doe | 2022 | 0 | 15 | 08/01 - 12/31 | 0.0694444 | Change | 33362 | 350 | 1 | Box Elder |
| CRO | Bear Mountain | Elk | Antlerless | 2024 | 0 | 20 | 08/01 - 01/31 | 0.0694444 | Renewal | 8900 | 0 | 16B | Sanpete |
| CRO | Double R Ranch | Elk | Antlerless | 2024 | 0 | 10 | 08/01 - 01/31 | 0.0694444 | Renewal | 12242 | 0 | 17A | Wasatch |
| CRO | Heaston East | Elk | Antlerless | 2024 | 0 | 24 | 08/01 - 01/31 | 0.0694444 | Renewal | 62791 | 0 | 18 | Salt Lake |
| CRO | Little Pole Canyon | Elk | Antlerless | 2022 | 3 | 12 | 08/01 - 01/31 | 25:75 | New | 11999.7 | 0 | 17A | Wasatch |
| CRO | Mountain Sky Ranch | Elk | Antlerless | 2022 | 0 | 10 | 08/01 - 01/31 | 0.0694444 | Renewal | 10213 | 0 | 16A | Utah |
| CRO CRO | Three C | Elk | Antlerless | 2024 2024 | 8 | 12 10 | 08/01 - 01/31 | 40:60 100 | Renewal | 14848 | 0 | 17A 17A | Wasatch |
| NERO | Wallsburg Avintaquin Canyon | Elk Elk | Antlerless Antlerless | 2024 | 0 | 10 | 08/01 - 01/31 08/01 - 01/31 | 50:50:00 | Renewal Renewal | 11278 9477 | 0 | 17A | Wasatch Duchesne |
| NERO | Diamond Mountain | Elk | Antlerless | 2024 | 1 | 2 | 08/01 - 01/31 | 40:60 | New | 10540.43 | 0 | | Uintah |
| NERO | Little Red Creek | Elk | Antlerless | 2024 | 0 | 15 | 08/01 - 01/31 | 0.0694444 | Renewal | 18100 | 0 | 17B | Wasatch |
| NERO | Moon Ranch | Elk | Antlerless | 2024 | 0 | 6 | 08/01 -01-31 | 0.0694444 | Renewal | 10256.72 | 0 | 17B | Duchesne |
| NERO | Sand Creek | Elk | Antlerless | 2024 | 0 | 5 | 08/01 - 01/31 | 0.0694444 | Renewal | 10200 | 0 | 17B | Duchesne |
| NRO | Bear Springs | Elk | Antlerless | 2024 | 0 | 2 | 08/01 - 01/31 | 0.0694444 | Renewal | 12459 | 0 | 3 | Weber |
| NRO | Causey Spring | Elk | Antlerless | 2022 | 0 | 5 | 08/01 - 1/31 | 0.0694444 | Renewal | 8725 | 537 | 4 | Weber |
| NRO | Chimney Rock | Elk | Antlerless | 2024 | 0 | 12 | 08/01 - 01/31 | 0.0694444 | Renewal | 38828 | 0 | 4 | Morgan |
| NRO | Coldwater Ranch | Elk | Antlerless | 2024 | 0 | 20 | 08/01 - 01/31 | 0.0694444 | Renewal | 33667 | 0 | 3 | Cache |
| NRO | Cotton Thomas | Elk | Antlerless | 2022 | 0 | 5 | 08/01 - 12/31 | 0.0694444 | Renewal | 13705 | 0 | 1 | Box Elder |
| NRO | Deseret | Elk | Antlerless | 2024 | 0 | 310 | 08/01 - 01/31 | 0.0694444 | Renewal | 225228 | 15359 | 4 | Rich |
| NRO | Double Cone | Elk | Antlerless | 2024 | 0 | 7 | 08/01 - 01/31 | 0.0694444 | Renewal | 5329 | 4365 | 1 | Box Elder |
| NRO | Durst Mountain | Elk | Antlerless | 2024 | 0 | 30 | 08/01 - 1/31 | 0.0694444 | Renewal | 26358 | 0 | 4 | Morgan |
| NRO | East Fork Chalk Creek | Elk | Antlerless | 2024 | 0 | 30 | 08/01 - 01/31 | 0.0694444 | Renewal | 15260 | 0 | | Summit |
| NRO | Ensign Ranches | Elk | Antlerless | 2024 | 20 | 60 | 08/01 - 01/31 | 25:75 | Renewal | 82049 | 0 | | Summit |
| NRO | Folley Ridge | Elk | Antlerless | 2024 | 0 | 20 | 08/01 - 01/31 | 0.0694444 | Renewal | 17106 | 0 | 4 | Morgan |
| NRO | George Creek | Deer | Antlerless | 2022 | 0 | 5 | 08/01 - 12/31 | 0.0694444 | Renewal | 11879 | 783 | 1 | Box Elder |
| NRO | Grass Valley/Clark Canyon | Elk | Antlerless | 2023 | 0 | 50 | 08/01 - 01/31 | 0.0694444 | Change | 56045 | 0 | 6 | Summit |
| NRO | Guildersleeve | Elk | Antlerless | 2024 | 0 | 20 | 08/01 - 01/31 | 0.0694444 | Renewal | 8000 | 0 | 4 | Morgan |
| NRO | Hardscrabble | Elk | Antlerless | 2023 | 0 | 10 | 08/01 - 01/31 | 0.0694444 | Renewal | 17623 | 0 | 5 | Morgan |
| NRO | Riverview Ranch LLC | Elk | Antlerless | 2022 | 3 | 7 | 08/01 - 01/31 | 40:60 | Change | 19817 | 13895 | 1 | Box Elder |
| NRO | Royal Ivory Outfitters | Elk | Antlerless | 2023 | 5 | 15 | 09/01 - 10/31 | 25:75 | Renewal | 10555 | 0 | 8 | Summit |
| NRO | SJ Ranch | Elk | Antlerless | 2024 | 0 | 6 | 08/01 - 01/31 | 0.0694444 | Renewal | 6476 | 0 | 2 | Cache |
| NRO | Sharp Mountain | Elk | Antlerless | 2024 | 0 | 10 | 08/01 - 01/31 | 0.0694444 | Change | 27103 | 0 | 3 | Cache |
| NRO | Skull Crack | Elk | Antlerless | 2024 | 0 | 15 | 08/01 - 01/31 | 0.0694444 | Renewal | 27961 | 0 | 4 | Weber |
| NRO | South Canyon | Elk Elk | Antlerless | 2024 | 0 | 10 | 08/01-01/31 | 0.0694444 | Renewal | 16260 | 480 0 | 3 | Cache |
| NRO | Strawberry Ridge | | Antlerless | 2022 2024 | 0 | 10 8 | 08/01 - 01/31 08/01 - 12/31 | 0.0694444 | Renewal | 23572 26725 | 0 | | Rich Roy Eldos |
| NRO NRO | The Rose of Snowville Two Bear | Deer Elk | Antlerless Antlerless | 2024 | | 60 | 08/01 - 12/31 | 25:75 0.0694444 | New Change | 34903 | 0 | 1 | Box Elder Summit |
| NRO | Weber Florence Creek/Stillman Creek | Elk | Antlerless | 2024 | 0 | 65 | 08/01 - 01/31 | 0.0694444 | Renewal | 42428 | 0 | 6 | Summit |
| NRO | Woodruff Creek South | Elk | Antlerless | 2022 | 0 | 8 | 08/01 - 01/31 | 0.0694444 | New | 11971 | 0 | 4 | Rich |
| SERO | Blackhawk | Elk | Antlerless | 2022 | 0 | 5 | 08/01 - 01/31 | 0.0694444 | Change | 18192 | 0 | 16B | Carbon |
| SERO | Hiawatha | Elk | Antlerless | 2024 | 6 | 9 | 8/1 - 1/31 | 40:60 | Renewal | 16129 | 0 | 16B | Carbon |
| SERO | Indian Head | Elk | Antlerless | 2024 | 0 | 12 | 08/01 - 01/31 | 0.0694444 | Renewal | 22744 | 1130 | 17C | Carbon |
| SERO | J.B. Ranch | Elk | Antlerless | 2022 | 14 | 21 | 08/01-1/31 | 40:60 | Renewal | 9162 | 0 | 13A | Grand |
| SERO | Jump Creek | Elk | Antlerless | 2024 | 6 | 9 | 08/01 - 01/31 | 40:60 | Renewal | 7255 | 0 | 16B | Carbon |
| SERO | Minnie Maud Ridge | Elk | Antlerless | 2023 | 0 | 8 | 08/01 - 01/31 | 0.0694444 | Renewal | 15940 | 0 | 11B | Carbon |
| SERO | Preston Nutter Ranch | Elk | Antlerless | 2024 | 0 | 8 | 8/1 - 1/31 | 0.0694444 | Renewal | 26851 | 0 | 11B | Carbon |
| SERO | Redd Ranches | Elk | Antlerless | 2023 | 0 | 35 | 08/01 - 01/31 | 0.0694444 | Renewal | 18926.91 | 0 | 13A | San Juan |
| SERO | Roan Cliffs | Elk | Antlerless | 2024 | 0 | 6 | 08/01 - 01/31 | 0.0694444 | Renewal | 10045 | 480 | 11B | Carbon |
| SERO | Scofield Canyons | Elk | Antlerless | 2024 | 0 | 9 | 8/1 - 1/31 | 0.0694444 | Renewal | 12310 | 40 | 16B | Utah |
| SERO | Scofield East | Elk | Antlerless | 2024 | 0 | 14 | 08/01 - 01/31 | 0.0694444 | Renewal | 10124 | 0 | 16B | Carbon |
| SERO | Scofield West | Elk | Antlerless | 2024 | 13 | 19 | 08/01 - 01/31 | 40:60 | Renewal | 11784 | 0 | 16B | Carbon |
| SERO | Soldier Summit | Elk | Antlerless | 2024 | 0 | 16 | 08/01 - 01/31 | 0.0694444 | Renewal | 22142 | 0 | 16B | Utah |
| SERO | Spring Creek/Dodge | Elk | Antlerless | 2024 | 5 | 15 | 08/01 - 01/31 | 25:75 | Renewal | 85374.21 | 0 | 14A | San Juan |
| SERO | Summit Point | Elk | Antlerless | 2022 | 5 | 5 | 08/01 - 01/31 | 50:50:00 | Change | 25974.72 | 0 | 14A | San Juan |
| SERO | West Ridge | Elk | Antlerless | 2024 | 0 | 5 | 08/01 - 01/31 | 0.0694444 | | 21982 | | 11B | Carbon |
| SRO | Alton | Elk | Antlerless | 2024 | 4 | 6 | 08/01 -01-31 | 40:60 | Renewal | 33995 | 1860 | 27 | Kane |
| SRO | Bar J Ranch | Elk | Antlerless | 2024 | 8 | 12 | 08/01 - 01/31 | 40:60 | Renewal | 5970 | 330 | | Sevier |
| SRO | Boobe Hole | Elk | Antlerless | 2024 | 0 | 10 | 09/01 - 12/31 | 0.0694444 | Renewal | 12000 | | 25A | Sevier |
| SRO | Grazing Pasture | Elk | Antlerless | 2022 | 6 | 9 | 08/1 - 01/31 | 40:60 | Renewal | 6700 | | 25A | Sevier |
| SRO SRO | Johnson Mountain Ranch | Elk | Antlerless | 2022 | 0 | 20 | | 0.0694444 | Renewal | 13200 | | 25A | Sevier |
| SRO | Mt Carmel | Deer | Antlerless | 2024 | 0 | 5 | 08/01 - 12/31 | 0.0694444 | Renewal | 14657.72 | 460 | 29 | Kane |
| SRO | Old Woman Plateau | Elk | Antlerless | 2024 | 0 | 4 | 08/01 - 01/31 | 0.0694444 | Renewal | 6657 | 1400 | | Sevier |
| SRO | Pahvant Ensign | Elk | Antlerless | 2023 | 0 | 6 | 08/01 - 01/31 | 0.0694444 | Renewal | 38417 | 0 | 21B | Millard |
| NERO | Antelope Creek Cottonwood Ridge | Pronghorn | Doe | 2024 2023 | 4 | b | 09/01 - 10/31 08/01 - 10/31 | 40:60 | Renewal Renewal | 19411.25 8331 | | 11A 11A | Duchesne Duchesne |
| NIEDO | Cottoffwood Ridge | Pronghorn | Doe | 2023 | 4 | 6 | 08/01 - 10/31 | 40:60 40:60 | New | 26725 | 0 | | Box Elder |
| | The Rose of Snownillo | | | | | | | | | | | | LUCA LIUCI |
| NERO NRO SERO | The Rose of Snowville Green River Flat | Pronghorn | Doe | | 1 A | 2 | | | | | | | |
| | The Rose of Snowville Green River Flat Pahvant Ensign | Pronghorn Pronghorn Pronghorn | Doe Doe | 2024 2024 2023 | 4 | 6 | 08/01 - 10/31 09/01 - 10/31 | 40:60 40:60 | New Renewal | 10500 38417 | 0 | 10B 21B | Grand Millard |

| Region | сwми | Species | Sex | First Year | Rec Private | Rec Public | Rec Hunt Date | Rec Ratio | COR Type | Acres Private | Acres Public | Unit | County |
|--------|-----------------------|---------|------------|---------------|----------------|---------------|---------------|-------------|----------|------------------|-----------------|------|-----------|
| NRO | The Rose of Snowville | Deer | Antlerless | 2024 | 2 | 8 | 08/01 - 12/31 | 25:75 | New | 26725 | 0 | 1 | Box Elder |
| SRO | Mt Carmel | Deer | Antlerless | 2024 | 0 | 5 | 08/01 - 12/31 | 0.069444444 | Renewal | 14657.72 | 460 | 29 | Kane |

| Region | сwми | Species | Sex | First Year | Rec Private | Rec Public | Rec Hunt Date | Rec Ratio | COR Type | Acres Private | Acres Public | Unit | County |
|--------|--|---------|------------|---------------|----------------|---------------|---------------|-----------|----------|------------------|-----------------|------|-----------|
| CRO | Bear Mountain | Elk | Antlerless | 2024 | 0 | 20 | 08/01 - 01/31 | 0.069444 | Renewal | 8900 | 0 | 16B | Sanpete |
| CRO | Double R Ranch | Elk | Antlerless | 2024 | 0 | 10 | 08/01 - 01/31 | 0.069444 | Renewal | 12242 | 0 | 17A | Wasatch |
| CRO | Heaston East | Elk | Antlerless | 2024 | 0 | 24 | 08/01 - 01/31 | 0.069444 | Renewal | 62791 | 0 | 18 | Salt Lake |
| CRO | Three C | Elk | Antlerless | 2024 | 8 | 12 | 08/01 - 01/31 | 40:60 | Renewal | 14848 | 0 | 17A | Wasatch |
| CRO | Wallsburg | Elk | Antlerless | 2024 | 0 | 10 | 08/01 - 01/31 | 100 | Renewal | 11278 | 0 | 17A | Wasatch |
| NERO | Avintaquin Canyon | Elk | Antlerless | 2024 | 4 | 4 | 08/01 - 01/31 | 50:50:00 | Renewal | 9477 | 0 | 17C | Duchesne |
| NERO | Diamond Mountain | Elk | Antlerless | 2024 | 1 | 2 | 08/01 - 01/31 | 40:60 | New | 10540.43 | 0 | 9C | Uintah |
| NERO | Little Red Creek | Elk | Antlerless | 2024 | 0 | 15 | 08/01 - 01/31 | 0.069444 | Renewal | 18100 | 0 | 17B | Wasatch |
| NERO | Moon Ranch | Elk | Antlerless | 2024 | 0 | 6 | 08/01 -01-31 | 0.069444 | Renewal | 10256.72 | 0 | 17B | Duchesne |
| NERO | Sand Creek | Elk | Antlerless | 2024 | 0 | 5 | 08/01 - 01/31 | 0.069444 | Renewal | 10200 | 0 | 17B | Duchesne |
| NRO | Bear Springs | Elk | Antlerless | 2024 | 0 | 2 | 08/01 - 01/31 | 0.069444 | Renewal | 12459 | 0 | 3 | Weber |
| NRO | Chimney Rock | Elk | Antlerless | 2024 | 0 | 12 | 08/01 - 01/31 | 0.069444 | Renewal | 38828 | 0 | 4 | Morgan |
| NRO | Coldwater Ranch | Elk | Antlerless | 2024 | 0 | 20 | 08/01 - 01/31 | 0.069444 | Renewal | 33667 | 0 | 3 | Cache |
| NRO | Deseret | Elk | Antlerless | 2024 | 0 | 310 | 08/01 - 01/31 | 0.069444 | Renewal | 225228 | 15359 | 4 | Rich |
| NRO | Double Cone | Elk | Antlerless | 2024 | 0 | 7 | 08/01 - 01/31 | 0.069444 | Renewal | 5329 | 4365 | 1 | Box Elder |
| NRO | Durst Mountain | Elk | Antlerless | 2024 | 0 | 30 | 08/01 - 1/31 | 0.069444 | Renewal | 26358 | 0 | 4 | Morgan |
| NRO | East Fork Chalk Creek | Elk | Antlerless | 2024 | 0 | 30 | 08/01 - 01/31 | 0.069444 | Renewal | 15260 | 0 | 6 | Summit |
| NRO | Ensign Ranches | Elk | Antlerless | 2024 | 20 | 60 | 08/01 - 01/31 | 25:75 | Renewal | 82049 | 0 | 6 | Summit |
| NRO | Folley Ridge | Elk | Antlerless | 2024 | 0 | 20 | 08/01 - 01/31 | 0.069444 | Renewal | 17106 | 0 | 4 | Morgan |
| NRO | Guildersleeve | Elk | Antlerless | 2024 | 0 | 20 | 08/01 - 01/31 | 0.069444 | Renewal | 8000 | 0 | 4 | Morgan |
| NRO | SJ Ranch | Elk | Antlerless | 2024 | 0 | 6 | 08/01 - 01/31 | 0.069444 | Renewal | 6476 | 0 | 2 | Cache |
| NRO | Sharp Mountain | Elk | Antlerless | 2024 | 0 | 10 | 08/01 - 01/31 | 0.069444 | Change | 27103 | 0 | 3 | Cache |
| NRO | Skull Crack | Elk | Antlerless | 2024 | 0 | 15 | 08/01 - 01/31 | 0.069444 | Renewal | 27961 | 0 | 4 | Weber |
| NRO | South Canyon | Elk | Antlerless | 2024 | 0 | 10 | 08/01-01/31 | 0.069444 | Renewal | 16260 | 480 | 3 | Cache |
| NRO | Two Bear | Elk | Antlerless | 2024 | 0 | 60 | 08/01 - 01/31 | 0.069444 | Change | 34903 | 0 | 6 | Summit |
| NRO | Weber Florence Creek/Stillman Creek | Elk | Antlerless | 2024 | 0 | 65 | 08/01 - 01/31 | 0.069444 | Renewal | 42428 | 0 | 6 | Summit |
| SERO | Hiawatha | Elk | Antlerless | 2024 | 6 | 9 | 8/1 - 1/31 | 40:60 | Renewal | 16129 | 0 | 16B | Carbon |
| SERO | Indian Head | Elk | Antlerless | 2024 | 0 | 12 | 08/01 - 01/31 | 0.069444 | Renewal | 22744 | | 17C | Carbon |
| SERO | Jump Creek | Elk | Antlerless | 2024 | 6 | 9 | 08/01 - 01/31 | 40:60 | Renewal | 7255 | 0 | 16B | Carbon |
| SERO | Preston Nutter Ranch | Elk | Antlerless | 2024 | 0 | 8 | 8/1 - 1/31 | 0.069444 | Renewal | 26851 | 0 | 11B | Carbon |
| SERO | Roan Cliffs | Elk | Antlerless | 2024 | 0 | 6 | 08/01 - 01/31 | 0.069444 | Renewal | 10045 | 480 | 11B | Carbon |
| SERO | Scofield Canyons | Elk | Antlerless | 2024 | 0 | 9 | 8/1 - 1/31 | 0.069444 | Renewal | 12310 | | 16B | Utah |
| SERO | Scofield East | Elk | Antlerless | 2024 | 0 | 14 | 08/01 - 01/31 | 0.069444 | Renewal | 10124 | 0 | 16B | Carbon |
| SERO | Scofield West | Elk | Antlerless | 2024 | 13 | 19 | 08/01 - 01/31 | 40:60 | Renewal | 11784 | 0 | 16B | Carbon |
| SERO | Soldier Summit | Elk | Antlerless | 2024 | 0 | 16 | 08/01 - 01/31 | 0.069444 | Renewal | 22142 | 0 | 16B | Utah |
| SERO | Spring Creek/Dodge | Elk | Antlerless | 2024 | 5 | 15 | 08/01 - 01/31 | 25:75 | Renewal | 85374.21 | | 14A | San Juan |
| SERO | West Ridge | Elk | Antlerless | 2024 | 0 | 5 | 08/01 - 01/31 | 0.069444 | Renewal | 21982 | | 11B | Carbon |
| SRO | Alton | Elk | Antlerless | 2024 | 4 | 6 | 08/01 -01-31 | 40:60 | Renewal | 33995 | 1860 | 27 | Kane |
| SRO | Bar J Ranch | Elk | Antlerless | 2024 | 8 | 12 | 08/01 - 01/31 | 40:60 | Renewal | 5970 | | 25A | Sevier |
| SRO | Boobe Hole | Elk | Antlerless | 2024 | 0 | 10 | 09/01 - 12/31 | 0.069444 | Renewal | 12000 | | 25A | Sevier |
| SRO | Old Woman Plateau | Elk | Antlerless | 2024 | 0 | 4 | 08/01 - 01/31 | 0.069444 | Renewal | 6657 | 1400 | 16B | Sevier |

75 939

| Region | сwми | Species | Sex | First Year | Rec Private | Rec Public | Rec Hunt Date | Rec Ratio | COR Type | Acres Private | Acres Public | Hinit | County |
|--------|-----------------------|-----------|-------|---------------|----------------|---------------|---------------|-----------|-------------|------------------|-----------------|-------|-----------|
| CRO | Westlake | Pronghorn | 2 Doe | 2024 | 4 | 6 | 09/01 - 10/31 | 40:60 | Renewal | 18717.37 | 0 | 19A | Utah |
| NERO | Antelope Creek | Pronghorn | Doe | 2024 | 4 | 6 | 09/01 - 10/31 | 40:60 | Renewal | 19411.25 | 0 | 11A | Duchesne |
| NRO | The Rose of Snowville | Pronghorn | Doe | 2024 | 1 | 2 | 08/01 - 12/31 | 40:60 | New | 26725 | 0 | 1 | Box Elder |
| SERO | Green River Flat | Pronghorn | Doe | 2024 | 4 | 6 | 08/01 - 10/31 | 40:60 | New | 10500 | 0 | 10B | Grand |
| SRO | Zane | Pronghorn | Doe | 2024 | 4 | 6 | 09/01 - 10/31 | 40:60 | Renewal | 10700 | 0 | 20 | Iron |
| | | | - | | 17 | 26 | | - | | | • | | 5 |

| Region | сwми | Species | Sex | First Year | Rec Private | Rec Public | Rec Hunt Date | Rec Ratio | COR Type | Acres Private | Acres Public | Unit | County |
|--------|--------------------|---------|------------|---------------|----------------|---------------|---------------|-------------|----------|------------------|-----------------|------|--------|
| CRO | Mountain Sky Ranch | Elk | Antlerless | 2022 | 0 | 10 | 08/01 - 01/31 | 0.069444444 | Renewal | 10213 | 0 | 16A | Utah |