RAC AGENDA – November 2012

- 1. Approval of Agenda - RAC Chair
- Approval of Minutes
 RAC Chair
- Old Business
 RAC Chair

5.

4.	Regional Update	INFORMATIONAL
	- DWR Regional Supervisor	

Anis Aoude, Wildlife Program Coordinator
6. CWMU Management Plans and Permit Numbers for 2013 ACTION

Bucks, Bulls & OIAL 2013 Season Dates and Application Timeline

Scott McFarlane, Wildlife Program Coordinator
 Landowner Permit Numbers for 2013 ACTION
 Scott McFarlane, Wildlife Program Coordinator

Region Specific Items - to be presented in the specified region only.

Meeting Locations

- NR RAC -Nov. 7th 6:00 PMSER RAC -Nov. 14th 6:30 PMBrigham City Community Center
24 N. 300 W., Brigham CitySER RAC -Nov. 14th 6:30 PMJohn Wesley Powell Museum
1765 E. Main St, Green River
- CR RAC -Nov. 8th 6:30 PMNER RAC -Nov. 15th 6:00 PMSpringville Public LibraryS. Main Street, SpringvilleBingham Entrepreneurship and Energy45 S. Main Street, Springville320 N. Aggie Blvd., Vernal
- SR RAC Nov. 13th 7:00 PM Cedar Middle School 2215 W. Royal Hunte Dr., Cedar City
- Board Meeting Dec 5- 1:00 pm Dec. 6 9:00 AM DNR Boardroom 1594 West North Temple, SLC



ACTION

MEMORANDUM

Date: October 16, 2012

To: Wildlife Board and Regional Advisory Council Members

From: Anis Aoude, Big Game Coordinator

SUBJECT: 2013 BBOIAL Season Dates

The attached documents summarize the Division's recommended changes to the current Big Game Guidebook and Rule.

BBOIAL season dates:

See attached tables for details.

Big Game Guidebook and Rule change recommendations:

Statewide Changes

1. We recommend allowing youth to purchase unlimited over the counter GS archery deer permits.

Sothern Region Changes

- 1. We recommend changing the Fillmore Oak Creek South Unit from Limited Entry to Any Bull. This change was in the unit plan passed by the Wildlife Board in May 2012.
- 2. We recommend changing the portion of the Beaver Unit west of I 15 to Any Bull. This change was in the unit plan passed by the Wildlife Board in May 2012

Southeastern Region Changes

- 1. We recommend modifying the Henry Mountains deer, elk, and bighorn sheep hunt boundaries and the San Rafael South pronghorn hunt boundary to exclude Capitol Reef National Park.
- 2. We recommend modifying the Book Cliffs South bighorn sheep and pronghorn hunt boundaries to match the deer boundary.
- 3. We recommend modifying the Book Cliffs Bitter Creek South LE elk boundary to match the deer boundary.
- 4. We recommend modifying the Nine Mile Range Creek hunt boundary for pronghorn, elk, and bighorn sheep to match the changes on the Book Cliffs.
- 5. We recommend modifying the La Sal Mountains and San Juan LE elk hunt boundary to match the changes made to the GS deer boundary.
- 6. We recommend modifying the La Sal Potash bighorn sheep and the La Sal South Cisco pronghorn hunt boundaries so they are the same. We will also rename both hunts so they have the same name (La Sal, Potash/South Cisco).

Northern Region Changes

- 1. We recommend modifying the Pilot Mountain LE elk hunt boundary to include some private land where depredation is occurring
- 2. We recommend adding a premium LE elk hunt on the Cache, Meadowville Unit to make it consistent statewide
- 3. We recommend adding a bighorn sheep hunt on the Pilot Mountains for 2013 per our agreement with Nevada (alternate years)
- 4. We recommend allowing the harvest of either sex on the Ogden extended archery hunt to be consistent statewide
- 5. Clarify boundary descriptions to informs hunters that the posted area around the meadow in Hardware Ranch WMA is closed to hunting

Central Region Changes

- 1. We recommend adding late Any Weapon LE elk hunts on the Wasatch, Nebo, and Deep Creek units to reduce crowding
- 2. We recommend adding a premium hunt on the Deep Creek Unit
- 3. We recommend adding a mountain goat hunt on the Nebo Unit
- 4. We recommend discontinuing the late doe only hunt on Wasatch Front extended archery hunt to be consistent with the Ogden area

Boundary description for new hunts or boundary changes on existing hunts are attached in the packet

Limited Entry Pronghorn

Archery Hunts

		2013	2013		
Hunt #	Hunt Name	Season Dates	Nonres Permits	Unit #	
5000	Beaver	Aug. 17-Sept. 13	n	22	
5001	Book Cliffs, Bitter Creek (pronghorn)	Aug. 17-Sept. 13	n	10	
5002	Book Cliffs, South	Aug. 17-Sept. 13	n	10	New Boundary
5003	Box Elder, Pilot Mtn (pronghorn)	Aug. 17-Sept. 13	n	1	
5004	Box Elder, Promontory	Aug. 17-Sept. 13	n	1	
5005	Box Elder, Puddle Valley	Aug. 17-Sept. 13	n	1	
5006	Box Elder, Snowville	Aug. 17-Sept. 13	n	1	
5007	Cache, North Rich	Aug. 17-Sept. 13	у	2	
5008	Fillmore, Black Rock	Aug. 17-Sept. 13	n	21	
5009	Mt Dutton/Paunsaugunt	Aug. 17-Sept. 13	У	24/27	
5010	Nine Mile, Anthro (pronghorn)	Aug. 17-Sept. 13	n	11	
5011	North Slope, Three Corners/West Daggett	Aug. 17-Sept. 13	у	8	
5012	Pine Valley	Aug. 17-Sept. 13	у	30	
5013	Plateau	Aug. 17-Sept. 13	У	25	
	San Rafael, Desert (pronghorn)	Aug. 17-Sept. 13		12	Discontinue hunt
5014	San Rafael, North	Aug. 17-Sept. 13	у	12	
5015	South Slope, Bonanza/Diamond Mtn	Aug. 17-Sept. 13	n	9	
5016	South Slope, Vernal	Aug. 17-Sept. 13	n	9	
5017	Southwest Desert	Aug. 17-Sept. 13	у	20	
5018	West Desert, Riverbed	Aug. 17-Sept. 13	у	19	
5019	West Desert, Rush Valley	Aug. 17-Sept. 13	n	19	
5020	West Desert, Snake Valley	Aug. 17-Sept. 13	n	19	

Muzzleloader hunts

		2013	2013	
Hunt #	Hunt Name	Season Dates	Nonres Permits	Unit #
5021	Plateau	Sept. 25-Oct. 3	У	25

Any Legal Weapon Hunts

		2013	2013		
Hunt #	Hunt Name	Season Dates	Nonres Permits	Unit #	
5022	Beaver	Sept. 14-Sept. 22	у	22	
5023	Book Cliffs, Bitter Creek (pronghorn)	Sept. 14-Sept. 22	у	10	
5024	Book Cliffs, South	Sept. 14-Sept. 22	У	10	New Boundary
5025	Box Elder, Pilot Mtn (pronghorn)	Sept. 14-Sept. 22	У	1	
5026	Box Elder, Promontory	Sept. 14-Sept. 22	У	1	
5027	Box Elder, Puddle Valley	Sept. 14-Sept. 22	у	1	
5028	Box Elder, Snowville	Sept. 14-Sept. 22	У	1	
5029	Cache, North Rich	Sept. 14-Sept. 22	у	2	
5030	Fillmore, Black Rock	Sept. 14-Sept. 22	n	21	
5031	Kaiparowits	Sept. 14-Sept. 22	n	26	
5032	La Sal, Potash/South Cisco	Sept. 14-Sept. 22	n	13	New Boundary and name
5033	Morgan-South Rich	Sept. 14-Sept. 22	У	4	
5034	Mt Dutton/Paunsaugunt	Sept. 14-Sept. 22	у	24/27	
5035	Nine Mile, Anthro (pronghorn)	Sept. 14-Sept. 22	у	11	
5036	Nine Mile, Range Creek	Sept. 14-Sept. 22	У	11	New Boundary
5037	North Slope, Summit	Sept. 14-Sept. 22	n	8	
5038	North Slope, Three Corners/West Daggett	Sept. 14-Sept. 22	У	8	
5039	Panguitch Lake	Sept. 14-Sept. 22	у	28	
5040	Pine Valley	Sept. 14-Sept. 22	У	30	
5041	Plateau	Sept. 14-Sept. 22	У	25	
5042	San Juan, Hatch Point	Sept. 14-Sept. 22	n	14	
5043	San Rafael, Desert (pronghorn)	Sept. 14-Sept. 22	У	12	New Boundary
5044	San Rafael, North	Sept. 14-Sept. 22	У	12	
5045	South Slope, Bonanza/Diamond Mtn	Sept. 14-Sept. 22	у	9	
5046	South Slope, Vernal	Sept. 14-Sept. 22	у	9	
5047	Southwest Desert	Sept. 14-Sept. 22	У	20	
5048	West Desert, Riverbed	Sept. 14-Sept. 22	У	19	
5049	West Desert, Rush Valley	Sept. 14-Sept. 22	у	19	
5050	West Desert, Snake Valley	Sept. 14-Sept. 22	у	19	

(y) At least one nonresident permit in 2013

(n) No nonresident permit in 2013

NOTE: Permit Numbers will be determined in May 2013

General Season Buck Deer

General Season Archery Hunts

			2013	2013
Hunt #	Hunt Name	Unit #	Season Dates	Nonres Permits
1500	Beaver (deer)	22	Aug. 17-Sept. 13	у
1501	Box Elder (deer)	1	Aug. 17-Sept. 13	у
1502	Cache (deer)	2	Aug. 17-Sept. 13	у
1503	Central Mtns, Manti/San Rafael (deer)	12/16B/16C	Aug. 17-Sept. 13	у
1504	Central Mtns, Nebo (deer)	16A	Aug. 17-Sept. 13	у
1505	Chalk Creek/East Canyon/Morgan-South Rich (dee	4/5/6	Aug. 17-Sept. 13	у
1506	Fillmore, Oak Creek (deer)	21A	Aug. 17-Sept. 13	у
1507	Fillmore, Pahvant (deer)	21B	Aug. 17-Sept. 13	у
1508	Kamas	7	Aug. 17-Sept. 13	у
1509	La Sal, La Sal Mtns (deer)	13A	Aug. 17-Sept. 13	у
1510	Monroe (deer)	23	Aug. 17-Sept. 13	у
1511	Mt Dutton (deer)	24	Aug. 17-Sept. 13	у
1512	Nine Mile (deer)	11	Aug. 17-Sept. 13	у
1513	North Slope (deer)	8	Aug. 17-Sept. 13	у
1514	Ogden (deer)	3	Aug. 17-Sept. 13	у
1515	Oquirrh-Stansbury (deer)	18	Aug. 17–Sept. 13	у
1516	Panguitch Lake (deer)	28	Aug. 17–Sept. 13	у
1517	Pine Valley (deer)	30	Aug. 17–Sept. 13	у
1518	Plateau, Boulder/Kaiparowits (deer)	25C/26	Aug. 17–Sept. 13	у
1519	Plateau, Fishlake (deer)	25A	Aug. 17-Sept. 13	у
1520	Plateau, Thousand Lakes (deer)	25B	Aug. 17-Sept. 13	у
1521	San Juan, Abajo Mtns (deer)	14A	Aug. 17–Sept. 13	у
1522	South Slope, Bonanza/Vernal (deer)	9B/9D	Aug. 17–Sept. 13	у
1523	South Slope, Yellowstone (deer)	9A	Aug. 17-Sept. 13	у
1524	Southwest Desert (deer)	20	Aug. 17–Sept. 13	у
1525	Wasatch Mtns, Avintaquin/Currant Creek (deer)	17B/17C	Aug. 17-Sept. 13	у
1526	Wasatch Mtns, West (deer)	17A	Aug. 17-Sept. 13	у
1527	West Desert, Tintic (deer)	19C	Aug. 17-Sept. 13	у
1528	West Desert, West (deer)	19A	Aug. 17-Sept. 13	у
1529	Zion (deer)	29	Aug. 17–Sept. 13	у

Genral Season Any Legal Weapon Hunts

			2013	2013
Hunt #	Hunt Name	Unit #	Season Dates	Nonres Permits
1530	Beaver (deer)	22	Oct. 19–Oct. 27	У
1531	Box Elder (deer)	1	Oct. 19–Oct. 27	У
1532	Cache (deer)	2	Oct. 19–Oct. 27	У
1533	Central Mtns, Manti/San Rafael (deer)	12/16B/16C	Oct. 19–Oct. 27	У
1534	Central Mtns, Nebo (deer)	16A	Oct. 19–Oct. 27	У
1535	Chalk Creek/East Canyon/Morgan-South Rich (dee	4/5/6	Oct. 19–Oct. 27	У
1536	Fillmore, Oak Creek (deer)	21A	Oct. 19–Oct. 27	У
1537	Fillmore, Pahvant (deer)	21B	Oct. 19–Oct. 27	У
1538	Kamas	7	Oct. 19–Oct. 27	У
1539	La Sal, La Sal Mtns (deer)	13A	Oct. 19–Oct. 27	У
1540	Monroe (deer)	23	Oct. 19–Oct. 27	У
1541	Mt Dutton (deer)	24	Oct. 19–Oct. 27	У
1542	Nine Mile (deer)	11	Oct. 19–Oct. 27	У
1543	North Slope (deer)	8	Oct. 19–Oct. 27	У
1544	Ogden (deer)	3	Oct. 19–Oct. 27	У
1545	Oquirrh-Stansbury (deer)	18	Oct. 19-Oct. 27	у
1546	Panguitch Lake (deer)	28	Oct. 19-Oct. 27	у
1547	Pine Valley (deer)	30	Oct. 19-Oct. 27	у
1548	Plateau, Boulder/Kaiparowits (deer)	25C/26	Oct. 19-Oct. 27	у
1549	Plateau, Fishlake (deer)	25A	Oct. 19-Oct. 27	у
1550	Plateau, Thousand Lakes (deer)	25B	Oct. 19–Oct. 27	у
1551	San Juan, Abajo Mtns (deer)	14A	Oct. 19–Oct. 27	У
1552	South Slope, Bonanza/Vernal (deer)	9B/9D	Oct. 19-Oct. 27	У
1553	South Slope, Yellowstone (deer)	9A	Oct. 19-Oct. 27	У
1554	Southwest Desert (deer)	20	Oct. 19-Oct. 27	У
1555	Wasatch Mtns, Avintaquin/Currant Creek (deer)	17B/17C	Oct. 19-Oct. 27	у
1556	Wasatch Mtns, West (deer)	17A	Oct. 19-Oct. 27	У
1557	West Desert, Tintic (deer)	19C	Oct. 19-Oct. 27	У
1558	West Desert, West (deer)	19A	Oct. 19-Oct. 27	У
1559	Zion (deer)	29	Oct. 19–Oct. 27	У

			2013	2013
Hunt #	Hunt Name	Unit #	Season Dates	Nonres Permits
1560	Beaver (deer)	22	Sept. 25-Oct. 3	у
1561	Box Elder (deer)	1	Sept. 25-Oct. 3	у
1562	Cache (deer)	2	Sept. 25-Oct. 3	у
1563	Central Mtns, Manti/San Rafael (deer)	12/16B/16C	Sept. 25-Oct. 3	у
1564	Central Mtns, Nebo (deer)	16A	Sept. 25-Oct. 3	у
1565	Chalk Creek/East Canyon/Morgan-South Rich (dee	4/5/6	Sept. 25-Oct. 3	у
1566	Fillmore, Oak Creek (deer)	21A	Sept. 25-Oct. 3	у
1567	Fillmore, Pahvant (deer)	21B	Sept. 25-Oct. 3	у
1568	Kamas	7	Sept. 25-Oct. 3	у
1569	La Sal, La Sal Mtns (deer)	13A	Sept. 25-Oct. 3	у
1570	Monroe (deer)	23	Sept. 25-Oct. 3	у
1571	Mt Dutton (deer)	24	Sept. 25-Oct. 3	у
1572	Nine Mile (deer)	11	Sept. 25–Oct. 3	у
1573	North Slope (deer)	8	Sept. 25-Oct. 3	у
1574	Ogden (deer)	3	Sept. 25-Oct. 3	у
1575	Oquirrh-Stansbury (deer)	18	Sept. 25-Oct. 3	у
1576	Panguitch Lake (deer)	28	Sept. 25-Oct. 3	у
1577	Pine Valley (deer)	30	Sept. 25-Oct. 3	у
1578	Plateau, Boulder/Kaiparowits (deer)	25C/26	Sept. 25-Oct. 3	у
1579	Plateau, Fishlake (deer)	25A	Sept. 25-Oct. 3	у
1580	Plateau, Thousand Lakes (deer)	25B	Sept. 25-Oct. 3	у
1581	San Juan, Abajo Mtns (deer)	14A	Sept. 25-Oct. 3	у
1582	South Slope, Bonanza/Vernal (deer)	9B/9D	Sept. 25-Oct. 3	у
1583	South Slope, Yellowstone (deer)	9A	Sept. 25-Oct. 3	у
1584	Southwest Desert (deer)	20	Sept. 25-Oct. 3	у
1585	Wasatch Mtns, Avintaquin/Currant Creek (deer)	17B/17C	Sept. 25-Oct. 3	у
1586	Wasatch Mtns, West (deer)	17A	Sept. 25-Oct. 3	у
1587	West Desert, Tintic (deer)	19C	Sept. 25-Oct. 3	у
1588	West Desert, West (deer)	19A	Sept. 25-Oct. 3	у
1589	Zion (deer)	29	Sept. 25–Oct. 3	у

Premium Limited Entry Buck Deer

Premium Archery Hunts

			2013	2013	
Hunt #	Hunt Name	Unit #	Season Dates	Nonres Permits	
1000	Henry Mtns (deer & elk)	15	Aug. 17–Sept. 13	У	New Boundary
1001	Paunsaugunt	27	Aug. 17–Sept. 13	у	

Premium Any Legal Weapon Hunts

			2013	2013	
Hunt #	Hunt Name	Unit #	Season Dates	Nonres Permits	
1002	Antelope Island	1	Nov. 15–Nov. 21	n	
1003	Henry Mtns (deer & elk)	15	Oct. 19–Oct. 27	у	New Boundary
1004	Paunsaugunt	27	Oct. 19–Oct. 27	у	

Premium Muzzleloader Hunts

			2013	2013	
Hunt #	Hunt Name	Unit #	Season Dates	Nonres Permits	
1005	Henry Mtns (deer & elk)	15	Sept. 25-Oct. 3	У	New Boundary
1006	Paunsaugunt	27	Sept. 25-Oct. 3	У	

Management Buck Hunt

			2013	2013	
Hunt #	Hunt Name	Unit #	Season Dates	Nonres Permits	
1007	Henry Mtns (deer & elk)	15	Oct. 28–Nov. 1	У	New Boundary
1008	Paunsaugunt	27	Oct. 30-Nov. 3	У	

Limited Entry Buck Deer

Limited Entry Archery Hunts

			2013	2013	
Hunt #	Hunt Name	Unit #	Season Dates	Nonres Permits	
1009	Book Cliffs	10	Aug. 17-Sept. 13	у	
1010	Fillmore, Oak Creek LE	21C	Aug. 17-Sept. 13	у	USFS lands west of I-15 only
1011	La Sal, Dolores Triangle	13B	Nov. 2–Nov. 15	n	
1012	San Juan, Elk Ridge	14B	Aug. 17–Sept. 13	у	
1013	South Slope, Diamond Mtn	9C	Aug. 17-Sept. 13	у	
1014	West Desert, Vernon	19B	Aug. 17-Sept. 13	у	

Limited Entry Any Legal Weapon Hunts

			2013	2013	
Hunt #	Hunt Name	Unit #	Season Dates	Nonres Permits	
1015	Book Cliffs	10	Oct. 19–Oct. 27	у	
1016	Fillmore, Oak Creek LE	21C	Oct. 19–Oct. 27	у	USFS lands west of I-15 only
1017	La Sal, Dolores Triangle	13B	Nov. 16-Nov. 24	у	
1018	San Juan, Elk Ridge	14B	Oct. 19-Oct. 27	у	
1019	South Slope, Diamond Mtn	9C	Oct. 19-Oct. 27	у	
1020	West Desert, Vernon	19B	Oct. 19–Oct. 27	у	

Limited Entry Muzzleloader Hunts

			2012	2012	
Hunt #	Hunt Name	Unit #	Season Dates	Nonres Permits	
1021	Book Cliffs	10	Sept. 25-Oct. 3	у	
1022	Cache, Crawford Mtn	2D	Nov. 16–Dec. 1	у	
1023	Fillmore, Oak Creek LE	21C	Sept. 25–Oct. 3	У	USFS lands west of I-15 only
1024	La Sal, Dolores Triangle	13B	Nov. 27–Dec. 6	n	
1025	San Juan, Elk Ridge	14B	Sept. 25-Oct. 3	у	
1026	South Slope, Diamond Mtn	9C	Sept. 25-Oct. 3	у	
1027	West Desert, Vernon	19B	Sept. 25–Oct. 3	у	

(y) At least one nonresident permit in 2013

(n) No nonresident permit in 2013

NOTE: Permit Numbers will be determined in May 2013

The 2013 DWR General Season Elk Dates RecommendationArchery SpikeAug. 17–Sep. 6Archery Any BullAug. 17–Sep. 13MuzzleloaderOct. 30–Nov. 7RifleOct. 5–Oct. 17Youth General Any BullSep. 14–Sep. 22Youth Late Season Any BullNov. 30 2013–Jan 15 2014

Limited Entry Bull Elk

Archery Hunts

		2013	2013		
Hunt #	Hunt Name	Season Dates	Nonres Permits	Unit #	
3000	Beaver	Aug. 17–Sept. 13	у	22	New Boundary
3001	Book Cliffs, Bitter Creek/South	Aug. 17-Sept. 13	У	10	New Boundary
3002	Book Cliffs, Little Creek Roadless	Aug. 17-Sept. 13	у	10	
3003	Cache, Meadowville	Aug. 17–Sept. 13	у	2	
3004	Cache, North	Aug. 17-Sept. 13	У	2	
3005	Cache, South	Aug. 17-Sept. 13	у	2	
3006	Central Mtns, Manti	Aug. 17-Sept. 13	у	16	
3007	Central Mtns, Nebo	Aug. 17-Sept. 13	у	16	
	Fillmore, Oak Creek South	Aug. 17–Sept. 13		21	Discontinue hunt
3008	Fillmore, Pahvant	Aug. 17-Sept. 13	У	21	
3009	La Sal, La Sal Mtns (elk)	Aug. 17-Sept. 13	у	13	New Boundary
3010	Monroe	Aug. 17–Sept. 13	У	23	
3011	Mt Dutton	Aug. 17–Sept. 13	У	24	
3012	Nine Mile, Anthro	Aug. 17–Sept. 13	n	11	
3013	North Slope, Three Corners	Aug. 17–Sept. 13	У	8	
3014	Oquirrh-Stansbury	Aug. 17–Sept. 13	У	18	
3015	Panguitch Lake	Aug. 17–Sept. 13	У	28	
3016	Paunsaugunt	Aug. 17–Sept. 13	У	27	
3017	Plateau, Boulder/Kaiparowits	Aug. 17–Sept. 13	У	25/26	
3018	Plateau, Fishlake/Thousand Lakes	Aug. 17–Sept. 13	У	25	
3019	San Juan (bull elk)	Aug. 17–Sept. 13	У	14	New Boundary
3020	South Slope, Diamond Mtn	Aug. 17–Sept. 13	У	9	
3021	Southwest Desert	Aug. 17–Sept. 13	у	20	
3022	Wasatch Mtns	Aug. 17–Sept. 13	у	17	
3023	West Desert, Deep Creek	Aug. 17–Sept. 13	У	19	

Any legal weapon (rifle) hunts

		2013	2013		
Hunt #	Hunt Name	Season Dates	Nonres Permits	Unit #	
3024	Beaver	Sept. 14–Sept. 22	У	22	New Boundary
3025	Beaver	Nov. 9–Nov. 17	У	22	New Boundary
3026	Book Cliffs, Bitter Creek/South	Sept. 14-Sept. 22	У	10	New Boundary
3027	Book Cliffs, Bitter Creek/South	Nov. 9–Nov. 17	У	10	New Boundary
3028	Book Cliffs, Little Creek Roadless	Sept. 14–Sept. 22	У	10	
3029	Box Elder, Grouse Creek	Sept. 14-Sept. 22	n	1	
3030	Box Elder, Pilot Mtn	Sept. 14–Oct. 4	n	1	New Boundary
3031	Cache, Meadowville	Sept. 14-Sept. 22	У	2	
3032	Cache, Meadowville	Nov. 9–Nov. 17	У	2	
3033	Cache, North	Sept. 14–Sept. 22	У	2	
3034	Cache, North	Nov. 9–Nov. 17	У	2	
3035	Cache, South	Sept. 14–Sept. 22	У	2	
3036	Cache, South	Nov. 9–Nov. 17	У	2	
3037	Central Mtns, Manti	Sept. 14-Sept. 22	У	16	
3038	Central Mtns, Manti	Nov. 9–Nov. 17	У	16	
3039	Central Mtns, Nebo	Sept. 14–Sept. 22	у	16	
3040	Central Mtns, Nebo	Nov. 9–Nov. 17	У	16	New Hunt
	Fillmore, Oak Creek South	Sept. 14–Sept. 22		21	Discontinue hunt
	Fillmore, Oak Creek South	Nov. 9–Nov. 17		21	Discontinue hunt

3041	Fillmore, Pahvant	Sept. 14-Sept. 22	у	21	7
3042	Fillmore, Pahvant	Nov. 9–Nov. 17	У	21	
3043	La Sal, Dolores Triangle	Dec. 7–Jan. 31	n	13	
3044	La Sal, La Sal Mtns (elk)	Sept. 14–Sept. 22	у	13	New Boundary
3045	La Sal, La Sal Mtns (elk)	Nov. 9–Nov. 17	У	13	New Boundary
3046	Monroe	Sept. 14–Sept. 22	У	23	
3047	Monroe	Nov. 9–Nov. 17	У	23	
3048	Mt Dutton	Sept. 14–Sept. 22	у	24	
3049	Mt Dutton	Nov. 9–Nov. 17	у	24	
3050	Nine Mile, Anthro	Sept. 14–Sept. 22	У	11	
3051	Nine Mile, Anthro	Nov. 9–Nov. 17	У	11	
3052	North Slope, Three Corners	Oct. 1-Oct. 14	у	8	
3053	Oquirrh-Stansbury	Sept. 14-Sept. 22	у	18	
3054	Oquirrh-Stansbury	Nov. 9–Nov. 17	у	18	
3055	Panguitch Lake	Sept. 14-Sept. 22	у	28	
3056	Panguitch Lake	Nov. 9–Nov. 17	у	28	
3057	Paunsaugunt	Sept. 14-Sept. 22	у	27	
3058	Paunsaugunt	Nov. 9–Nov. 17	у	27	
3059	Plateau, Boulder/Kaiparowits	Sept. 14–Sept. 22	у	25/26	
3060	Plateau, Boulder/Kaiparowits	Nov. 9–Nov. 17	у	25/26	
3061	Plateau, Fishlake/Thousand Lakes	Sept. 14–Sept. 22	у	25	
3062	Plateau, Fishlake/Thousand Lakes	Nov. 9–Nov. 17	у	25	
3063	San Juan (bull elk)	Sept. 14–Sept. 22	у	14	New Boundary
3064	San Juan (bull elk)	Nov. 9–Nov. 17	у	14	New Boundary
3065	South Slope, Diamond Mtn	Sept. 14–Sept. 22	у	9	
3066	South Slope, Diamond Mtn	Oct. 5- Oct. 17	у	9	
3067	Southwest Desert	Sept. 14-Sept. 22	У	20	
3068	Southwest Desert	Nov. 9–Nov. 17	у	20	
3069	Wasatch Mtns	Sept. 14–Sept. 22	у	17	
3070	Wasatch Mtns	Nov. 9–Nov. 17	У	17	New Hunt
3071	West Desert, Deep Creek	Sept. 14–Sept. 22	У	19	
3072	West Desert, Deep Creek	Nov. 9–Nov. 17	У	19	New Hunt

Muzzleloader Hunts

		2013	2013		
Hunt #	Hunt Name	Season Dates	Nonres Permits	Unit #	
3073	Beaver	Sept. 25–Oct. 3	у	22	New Boundary
3074	Book Cliffs, Bitter Creek/South	Sept. 25–Oct. 3	у	10	
3075	Book Cliffs, Little Creek Roadless	Sept. 25–Oct. 3	у	10	
3076	Cache, Meadowville	Sept. 25–Oct. 3	у	2	
3077	Cache, North	Sept. 25–Oct. 3	У	2	
3078	Cache, South	Sept. 25–Oct. 3	У	2	
3079	Central Mtns, Manti	Sept. 25–Oct. 3	У	16	
3080	Central Mtns, Nebo	Sept. 25–Oct. 3	У	16	
	Fillmore, Oak Creek South	Sept. 25–Oct. 3		21	Discontinue hunt
3081	Fillmore, Pahvant	Sept. 25–Oct. 3	у	21	
3082	La Sal, La Sal Mtns (elk)	Sept. 25–Oct. 3	У	13	
3083	Monroe	Sept. 25–Oct. 3	У	23	
3084	Mt Dutton	Sept. 25–Oct. 3	У	24	
3085	Nine Mile, Anthro	Sept. 25–Oct. 3	n	11	
3086	North Slope, Three Corners	Oct. 30 - Nov. 7	У	8	
3087	Oquirrh-Stansbury	Sept. 25–Oct. 3	У	18	
3088	Panguitch Lake	Sept. 25–Oct. 3	У	28	
3089	Paunsaugunt	Sept. 25–Oct. 3	У	27	
3090	Plateau, Boulder/Kaiparowits	Sept. 25–Oct. 3	У	25/26	
3091	Plateau, Fishlake/Thousand Lakes	Sept. 25–Oct. 3	у	25	
3092	San Juan (bull elk)	Sept. 25–Oct. 3	У	14	New Boundary
3093	South Slope, Diamond Mtn	Sept. 25–Oct. 3	У	9	
3094	Southwest Desert	Sept. 25-Oct. 3	у	20	
3095	Wasatch Mtns	Sept. 25-Oct. 3	у	17	
3096	West Desert, Deep Creek	Sept. 25–Oct. 3	У	19	

Premium Hunts

		2013	2013		
Hunt #	Hunt Name	Season Dates	Nonres Permits	Unit #	
3097	Beaver	All Limited Entry Seasons	n	22	New Boundary
3098	Book Cliffs, Bitter Creek/South	All Limited Entry Seasons	n	10	
3099	Book Cliffs, Little Creek Roadless	All Limited Entry Seasons	n	10	
3100	Cache, Meadowville	All Limited Entry Seasons	n	2	New hunt
3101	Cache, North	All Limited Entry Seasons	n	2	
3102	Cache, South	All Limited Entry Seasons	n	2	
3103	Central Mtns, Manti	All Limited Entry Seasons	У	16	
3104	Central Mtns, Nebo	All Limited Entry Seasons	n	16	
	Fillmore, Oak Creek South	All Limited Entry Seasons		21	Discontinue hunt
3105	Fillmore, Pahvant	All Limited Entry Seasons	n	21	
3106	La Sal, La Sal Mtns (elk)	All Limited Entry Seasons	n	13	
3107	Monroe	All Limited Entry Seasons	n	23	
3108	Mt Dutton	All Limited Entry Seasons	n	24	
3109	Nine Mile, Anthro	All Limited Entry Seasons	n	11	
3110	North Slope, Three Corners	All Limited Entry Seasons	n	8	
3111	Oquirrh-Stansbury	All Limited Entry Seasons	n	18	
3112	Panguitch Lake	All Limited Entry Seasons	n	28	
3113	Paunsaugunt	All Limited Entry Seasons	n	27	
3114	Plateau, Boulder/Kaiparowits	All Limited Entry Seasons	n	25/26	
3115	Plateau, Fishlake/Thousand Lakes	All Limited Entry Seasons	n	25	
3116	San Juan (bull elk)	All Limited Entry Seasons	n	14	New Boundary
3117	South Slope, Diamond Mtn	All Limited Entry Seasons	n	9	
3118	Southwest Desert	All Limited Entry Seasons	n	20	
3119	Wasatch Mtns	All Limited Entry Seasons	У	17	
3120	West Desert, Deep Creek	All Limited Entry Seasons	n	19	New hunt

Youth Any Bull Hunts

		2013	2013	
Hunt #	Hunt Name	Season Dates	Nonres Permits	Unit #
3498	Youth General Any Bull Elk	Sept. 14–Sept. 22	У	N/A
3499	Youth Late Season Any Bull	Nov. 30, 2013–Jan. 15, 2014	У	9

(y) At least one nonresident permit in 2013

(n) No nonresident permit in 2013

NOTE: Permit Numbers will be determined in May 2013

ONCE IN A LIFETIME SPECIES

Bull N	Noose	2013	2013		
Hunt #	Hunt Name	Season Dates	Nonres Permits	Unit #	
6000	Cache (moose)	Sept. 14-Oct. 17	У	2	
6001	Chalk Creek	Sept. 14-Oct. 17	n	6	This unit is con
6002	East Canyon	Sept. 14-Oct. 17	У	5	This unit is con
6003	East Canyon, Morgan-Summit	Sept. 14-Oct. 17	n	5	This unit is con
6004	Kamas	Sept. 14-Oct. 17	n	7	
6005	Morgan-South Rich	Sept. 14–Oct. 17	n	4	This unit is con
6006	North Slope, Summit	Sept. 14-Oct. 17	n	8	
6007	North Slope, Three Corners/West Daggett	Sept. 14-Oct. 17	У	8	
6008	Ogden	Sept. 14-Oct. 17	У	3	This unit is con
6009	South Slope, Diamond Mtn/Vernal	Sept. 14–Oct. 17	n	9	
6010	South Slope, Yellowstone	Sept. 14-Oct. 17	n	9	
6011	Wasatch Mtns	Sept. 14-Oct. 17	У	17	

†This unit is composed of all or largely private property. Hunters should acquire written permission from the landowner before applying for this hunt.

Bisor	1	2013	2013		
Hunt #	Hunt Name	Season Dates	Nonres Permits	Unit #	
6500	Antelope Island	Dec. 3–Dec. 5	У	1	
6501	Book Cliffs, Agency Draw	Nov. 30, 2013–Jan. 31, 2014	n	10	Hunter's choice
6502	Henry Mtns (bison)	Nov. 30–Dec. 15	У	15	Cow only
6503	Henry Mtns (bison)	Nov. 2–Nov. 14	У	15	Hunter's choice
6504	Henry Mtns (bison)	Nov. 16–Nov. 28	У	15	Hunter's choice
6505	Henry Mtns (bison)	Dec. 16–Dec. 31	У	15	Cow only

Dese	rt Bighorn Sheep	2013	2013		
Hunt #	Hunt Name	Season Dates	Nonres Permits	Unit #	
6600	Henry Mtns (desert bighorn)	Sept. 14–Nov. 6	n	15	New Boundary
6601	Kaiparowits, East	Sept. 14-Nov. 6	У	26	Nonresidents n
6602	Kaiparowits, Escalante	Sept. 14–Nov. 6	n	26	
6603	Kaiparowits, West	Sept. 14–Nov. 6	n	26	
6604	La Sal, Potash/South Cisco	Sept. 14-Nov. 6	У	13	New Boundary
6605	Pine Valley, Virgin River	Oct. 26–Dec. 27	n	30	
6606	San Juan, Lockhart	Sept. 14–Nov. 6	n	14	
6607	San Juan, South	Sept. 14–Nov. 6	n	14	
6608	San Rafael, Dirty Devil	Sept. 14-Nov. 6	У	12	Nonresidents n
6609	San Rafael, North	Sept. 14-Nov. 6	n	12	
6610	San Rafael, South	Sept. 14–Nov. 6	У	12	Nonresidents n
6611	Zion	Sept. 14–Nov. 6	У	29	

† Nonresidents may hunt all Kaiparowits subunits-Apply for hunt #6601

‡ Nonresidents may hunt both the North and South San Rafael subunits-Apply for hunt #6610

Rock	y Mountain Bighorn Sheep	2013	2013]
Hunt #	Hunt Name	Season Dates	Nonres Permits	Unit #	
6700	Antelope Island	Nov. 15–Nov. 21	n	1]
6701	Book Cliffs, South	Nov. 1–Nov. 30	у	10	New Boundary
6702	Box Elder, Newfoundland Mtn	Nov. 1–Nov. 30	у	1	
6703	Box Elder, Pilot Mtn	Aug. 31Oct. 30	n	1	Permits split be
6704	Nine Mile, Range Creek	Nov. 1–Nov. 30	У	11	New Boundary
6705	North Slope, Three Corners Bare Top	Sept. 15-Nov. 30	n	8]
6706	North Slope, West Daggett	Nov. 1–Nov. 30	n	8]
6707	Stansbury	Nov. 1–Nov. 30	n	19]

Rock	y Mountain Goat	2013	2013	
Hunt #	Hunt Name	Season Dates	Nonres Permits	Unit #
6800	Beaver	Sept. 7–Sept. 20	У	22
6801	Beaver	Sept. 21-Oct. 13	У	22

6802	Beaver	Sept. 30-Oct. 13	у	22	Female goat or
6803	Central Mtns, Nebo	Sept. 9–Oct. 13	n	16	New hunt
6804	Chalk Creek/Kamas (Goat)	Sept. 9–Oct. 13	у	6/7	
6805	North Slope/South Slope, High Uintas Central	Sept. 9–Oct. 13	у	8/9	
6806	North Slope/South Slope, High Uintas East	Sept. 9–Oct. 13	n	8/9	
6807	North Slope/South Slope, High Uintas Leidy Peak	Sept. 9–Oct. 13	n	8/9	
6808	North Slope/South Slope, High Uintas West	Sept. 9–Oct. 13	у	8/9	
6809	Ogden, Willard Peak	Sept. 9-Sept. 22	у	3	
6810	Ogden, Willard Peak	Sept. 23-Oct. 13	у	3	
6811	Ogden, Willard Peak	Sept. 30-Oct. 13	у	3	Female goat or
6812	Wasatch Mtns, Box Elder Peak	Sept. 9–Oct. 13	n	17	
6813	Wasatch Mtns, Lone Peak	Sept. 9–Oct. 13	у	17	Nonresidents n
6814	Wasatch Mtns, Provo Peak	Sept. 9–Oct. 13	n	17	
6815	Wasatch Mtns, Timpanogos	Sept. 9–Oct. 13	n	17	

Nonresidents may hunt all Wasatch Mtns subunitsÑApply for hunt #6812

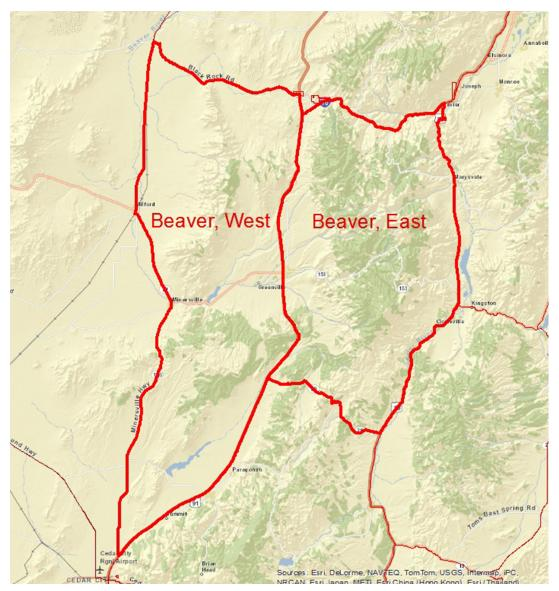
(y) At least one nonresident permit in 2013

(n) No nonresident permit in 2013

NOTE: Permit Numbers will be determined in May 2013

UNIT 22 Beaver, West

SPECIES Elk

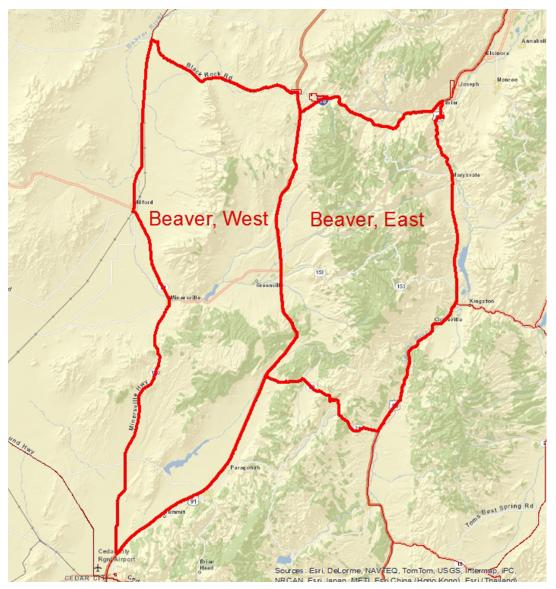


Rational: Recommending that the west portion of the Beaver limited entry elk be made an any bull unit.

New season dates: Dates will fall into the set general season elk.

New hunt boundary description: Beaver, West. Boundary begins at SR-130 and I-15; north on SR-130 to SR-21; north on SR-21 to SR-257; north on SR-257 to Black Rock Road; east on Black Rock Road to I-15; south on I-15 to SR-130; Excludes all CWMUs. USGS 1:100,000 Maps: Beaver, Cedar City, Panguitch, Wah Wah North, Wah Wah South.

UNIT 22 Beaver, East SPECIES Elk



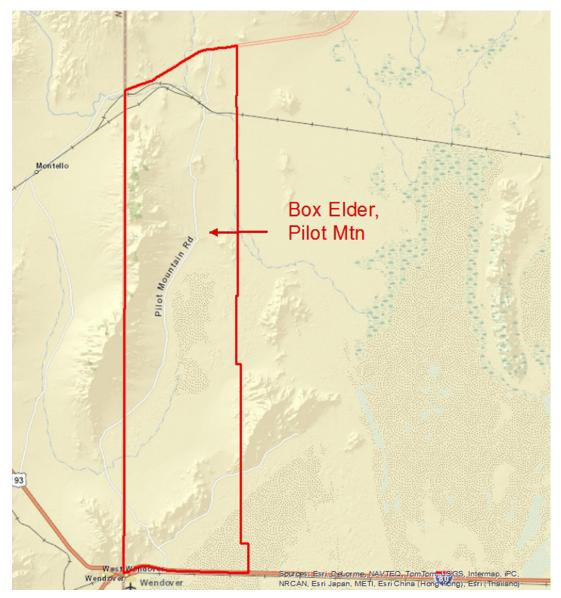
Rational: Recommend changing the west side of the Beaver unit to a any bull unit. The remaining east side would need a new boundary description.

New season dates: Dates would be same as all limited entry elk hunt dates statewide.

New boundary: Beaver, East. Beaver, Garfield, Iron, Millard, Piute and Sevier counties--Boundary begins at I-15 and I-70; east on I-70 to US-89; south on US-89 to SR-20; west on SR-20 to I-15; north on I-15 to I-70. Excludes all CWMUs. USGS 1:100,000 Maps: Beaver, Panguitch, Richfield

UNIT Pilot Mountain

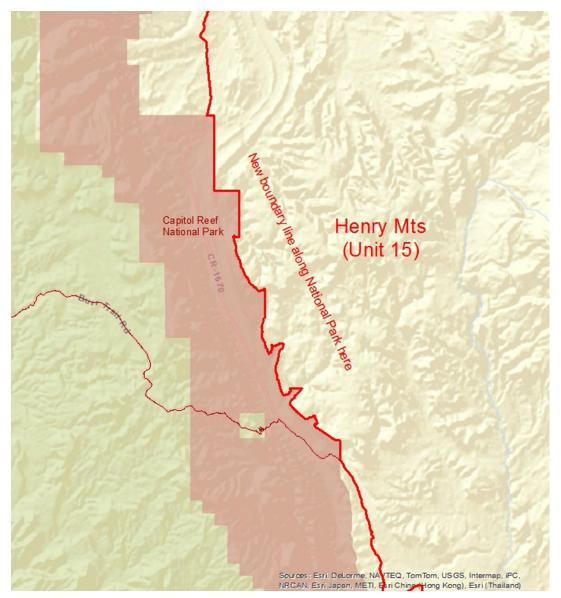
SPECIES Elk



Rational: Elk use is concentrated around the springs and agricultural fields located on the east side of the Pilot Mtn. road. In order to alleviate depredation situations, elk need to be targeted on the TL Bar ranch agricultural fields. Moving the elk hunt boundary east to the section line will enable hunters to access elk in the currently closed area.

New boundary: Box Elder and Tooele counties—Boundary begins at SR-30 and the Utah-Nevada state line; east along SR-30 to the township line separating Range 17 West and Range 18 West; south along this township line to I-80; west along I-80 to the Utah-Nevada state line; north along this state line to SR-30. This subunit also includes Nevada's newly formed/named unit 091. (Prior to 2007, it was known as unit 079. The Nevada Pilot subunit used to include the Toanna range to the west. The Toanna's were removed from the Pilot subunit and retained the old Nevada subunit name of 079).

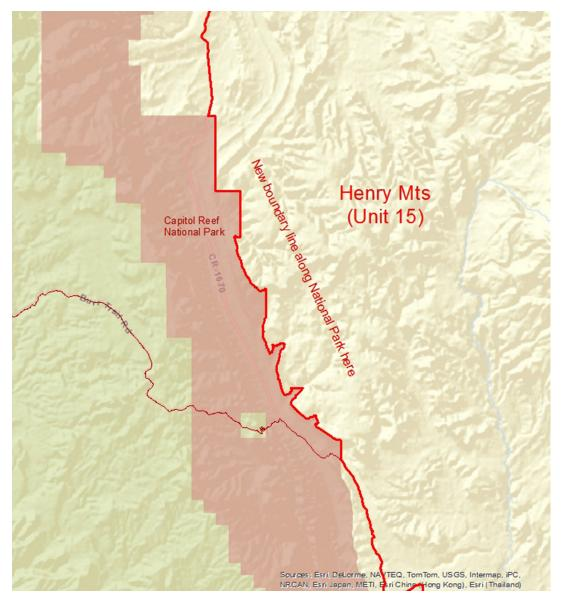
UNIT Unit 15
SPECIES Desert Bighorn/Elk



Rational: Accuracy and consistency between hunt boundaries.

New boundary: Garfield, Kane and Wayne counties—Boundary begins in Hanksville at the junction of SR-24 and SR-95; south on SR-95 to the west shoreline of Lake Powell; south along this shoreline to SR-276 at Bullfrog; north on SR-276 to the Burr Trail-Notom road; north on this road to the Capitol Reef National Park boundary; north on this boundary to the Burr Trail-Notom road at The Narrows and Divide Canyon; north on this road to SR-24; east on SR-24 to SR-95 at Hanksville. EXCLUDES ALL NATIONAL PARKS. USGS 1:100,000 Maps: Escalante, Loa, Hanksville, Hite Crossing. Boundary questions? Call the Price office, 435-613-3700.

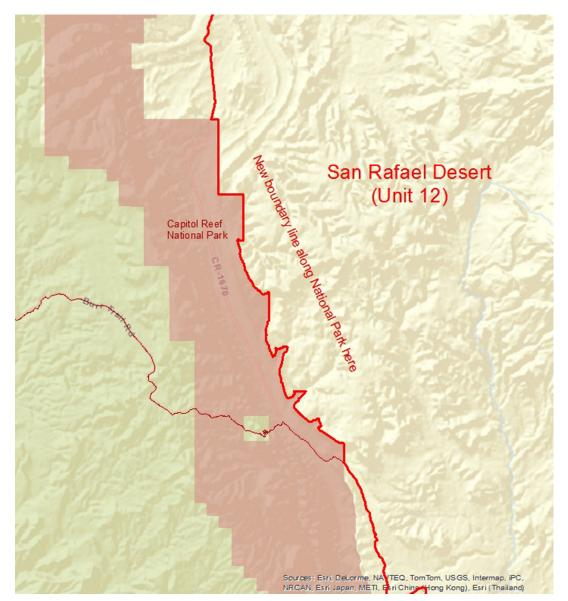
UNIT Unit 15 SPECIES Deer



Rational: Accuracy and consistency between hunt boundaries.

New boundary: Garfield, Kane and Wayne counties—Boundary begins on SR-95 at a point two miles south of Hanksville; south on SR-95 to Lake Powell; south along the west shore of Lake Powell to SR-276 at Bullfrog; north on SR-276 to the Burr Trail-Notom road; north on this road to the Capitol Reef National Park boundary; north on this boundary to the Burr Trail-Notom road at The Narrows and Divide Canyon; north on this road to a point two miles south of SR-24; east along a line that is two miles south of SR-24 to SR-95. EXCLUDES ALL NATIONAL PARKS. USGS 1:100,000 Maps: Escalante, Hanksville, Hite Crossing, Loa. Boundary questions? Call the Price office, 435-613-3700.

UNIT 12 SPECIES Pronghorn

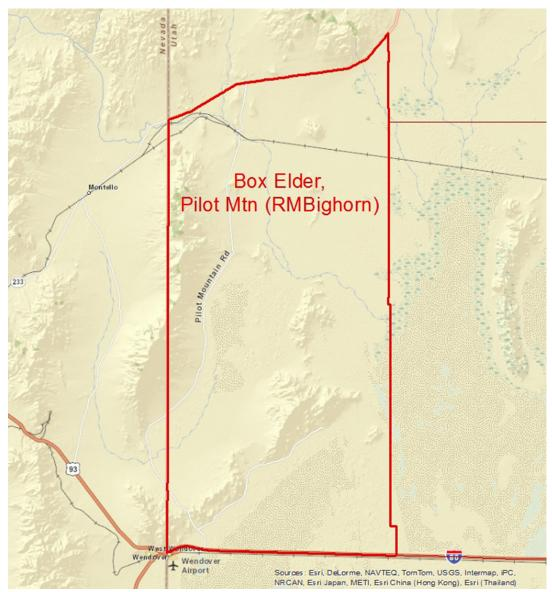


Rational: Accuracy and consistency between hunt boundaries.

New boundary: Emery, Sevier, Wayne, Kane, and Garfield counties—Boundary begins at the crossing of I-70 over the Green River; south along the Green River to the Colorado River; south along the Colorado River and the west shoreline of Lake Powell; south along this shoreline to SR-276 at Bullfrog; north on SR-276 to the Burr Trail-Notom road; north on this road to the Capitol Reef National Park boundary; north on this boundary to the Burr Trail-Notom road at The Narrows and Divide Canyon; north on this road to SR-24; east on SR-24 to Caineville and the Caineville Wash road; north along this road to the Cathedral Valley road; west on this road to Rock Springs Bench and the Last Chance Desert road; north on this road to the Blue Flats road; north and east on this road to the Willow Springs road; north on this road to wards Windy Peak and the Windy Peak road; west on this road to I-70; east on I-70 to the Green River. EXCLUDES ALL NATIONAL PARKS. USGS 1:100,000 Maps: Escalante, Loa, Hanksville, Hite Crossing, Huntington, Salina, San Rafael Desert. Boundary questions? Call the Price office, 435-613-3700.

NEW HUNT RECOMMENDATION

UNIT Unit 1 Box Elder, Pilot Mountain
SPECIES Rocky Mountain Bighorn Sheep



Rational: The Pilot Mtn bighorn sheep hunt is part of an inter-state agreement that allows Utah and Nevada to issue bighorn sheep tags that can be used in both states. Up until now, Utah and Nevada have alternated years when they would issue permits. Starting in 2013, both states will split the permits that are determined using an aerial population survey. The fall 2012 survey resulted in 13 class III+ rams, 25 ewes, and 1 lamb to warrant a 2013 hunt. Only two permits will be recommended for 2013 (1 Utah, 1 Nevada) based off the 13 rams and poor lamb production. On years where enough rams are found to issue an odd number of permits, Utah will receive the extra permit the first time, followed by Nevada the next time an odd number of permits is warranted, and then alternate on that schedule.

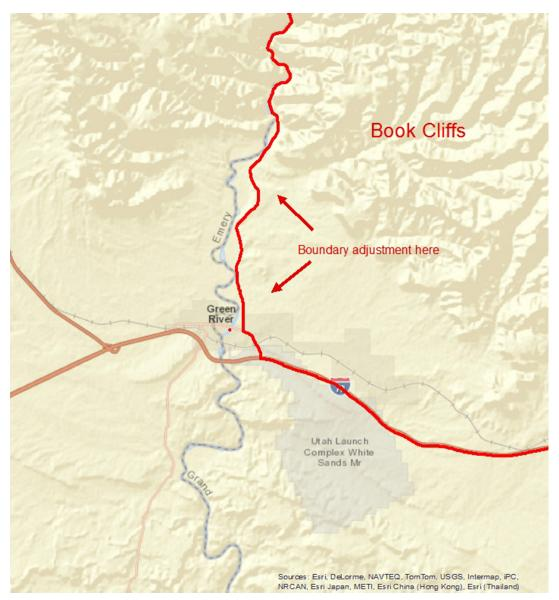
New season dates: August 31–October 30, 2013

New boundary: Box Elder, Pilot Mountain (Bighorn Sheep). Box Elder and Tooele counties - Boundary begins at SR-30 and the Utah-Nevada state line; east on SR-30 to the township line separating Range 15 West and Range 16 West; south along this township line to I-80; then west on I-80 to the Utah-Nevada state line; north on this state line to SR-30. Hunters with this permit may hunt Nevada's portion of this interstate unit (091) and abide by Nevada laws. USGS 1:100,000 Maps: Newfoundland Mtns., Bonneville Salt Flats, Wells, Wendover. Boundary questions? Call the Ogden office, 801-476-2740.

Discussion: Hunt structure, season dates and permit numbers were discussed and agreed upon with Nevada biologist Kari Huebner on Oct. 2–3.

UNIT 10 Book Cliffs, Bitter Creek/South

SPECIES Elk

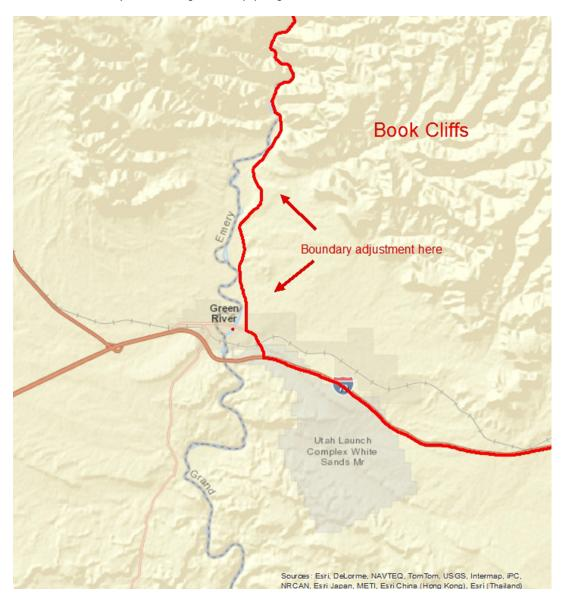


Rational: Very small change in the southwest corner of the Book Cliffs boundary to have a consistent boundary with the Book Cliffs deer boundary.

New boundary: Grand and Uintah counties—Boundary begins at the Utah-Colorado state line and the White River; west along this river to the Green River; south along this river to Swasey's Boat Ramp and the Hastings Road; south on this road to SR-19; south and east on SR-19 to Exit 164 on 1-70 near the town of Green River; east on I-70 to the Utah-Colorado state line; north on this state line to the White River. EXCLUDING THE BOOK CLIFFS, LITTLE CREEK ROADLESS UNIT. EXCLUDING ALL NATIVE AMERICAN TRUST LAND WITHIN THIS BOUNDARY. USGS 1:100,000 Maps: Huntington, Moab, Price, Seep Ridge, Vernal, Westwater. Boundary questions? Call the Vernal office, 435-781-9453 or the Price office, 435-613-3700. EXCLUDES Book Cliffs, Little Creek Roadless Unit as follows: Book Cliffs, Little Creek Roadless Grand County—Boundary begins at Steer Ridge road and Ten Mile Knoll; southwest along Diamond Ridge and the Book Cliffs summit (north-south drainage divide) to the Uintah and Ouray Indian Reservation boundary (Hells Hole/head of Sego Canyon); north along this boundary (west side of West Willow Creek) to the Wildlife Management Area/Ute Tribe Fence at the confluence of East and West Willow Creek; northeast to the west fork of the Steer Ridge road (NW 1/4 Sec 7, T17 S R 21 E); south and east along the Steer Ridge road (atop the drainage divide) to Ten Mile Knoll. EXCLUDING ALL NATIVE AMERICAN TRUST LAND WITHIN THIS BOUND-ARY. USGS 1:100,000 Maps: Westwater. Boundary questions? Call the Vernal office, 435-781-9453.

UNIT 10 Book Cliffs, South

SPECIES Rocky Mountain bighorn sheep, pronghorn and mule deer



Rational: Very small change in the southwest corner of the Book Cliffs boundary to have a consistent boundary for all Book Cliffs hunts.

New boundary: Grand County—Boundary begins at the Utah-Colorado state line and the summit and drainage divide of the Book Cliffs; west along this summit and drainage divide to Diamond Ridge; southwest along Diamond Ridge and the Book Cliffs summit (north-south drainage divide) to the Uintah and Ouray Indian Reservation boundary (Hells Hole/head of Sego Canyon); west along this boundary to the Green River; south along this river to Swasey's Boat Ramp and the Hastings Road; south on this road to SR-19; south and east on SR-19 to Exit 164 on 1-70 near the town of Green River; east along I-70 to the Utah-Colorado state line; north along this state line to the summit and drainage divide of the Book Cliffs. EXCLUDES ALL NATIVE AMERICAN TRUST LAND WITHIN THE BOUNDARY. USGS 1:100,000 Maps: Huntington, Moab, Westwater. Boundary questions? Call the Price office, 435-613-3700

Discussion: The pronghorn unit also known as Book Cliffs, Cisco. The Rocky Mountain bighorn sheep unit also known as Book Cliffs, Rattlesnake.

UNIT La Sal, La Sal Mtns SPECIES Elk and deer

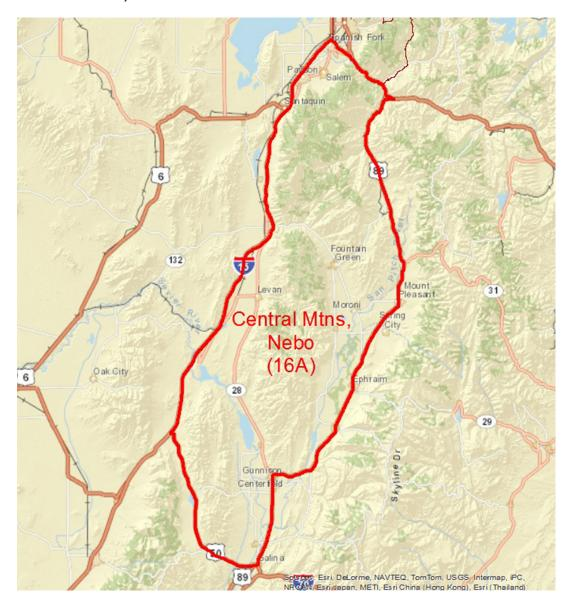


Rational: Correct boundary description error and add boundary change to be consistent with La Sal Mtns. deer unit boundary.

New boundary: Grand and San Juan counties—Boundary begins at I-70 and the Green River; south along the Green River to the Colorado River; north along this river to Kane Springs Creek; southeast along this creek to Hatch Wash; south east along this wash to US-191; south on US-191 to Big Indian Road; east on this road to Lisbon Valley Road; east on this road to Island Mesa Road; east on this road to the Utah-Colorado state line; north on this state line to the Dolores River; northwest along this river to the Colorado River; northeast along this river to the Utah-Colorado state line; north on this state line to I-70; west on I-70 to the Green River. EXCLUDES ALL NATIONAL PARKS. EXCLUDES ALL CWMUs. USGS 1:100,000 Maps: La Sal, Moab, San Rafael Desert, Westwater. Boundary questions? Call the Price office, 435-613-3700.

NEW HUNT RECOMMENDATION

UNIT 16A Central Mtns, Nebo SPECIES Rocky Mountain Goat



Rational: Goat population levels can support a hunt on the Nebo Unit.

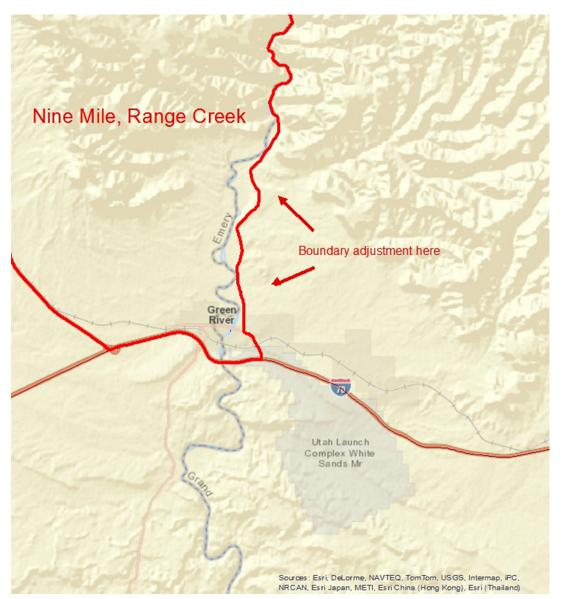
Season dates: Sept 11 - Oct. 15 (Same as other Goat hunts)

New boundary: Juab, Millard, Sanpete, Sevier and Utah counties—Boundary begins at US-6 and I-15 at Spanish Fork; southeast on US-6 to US-89 near Thistle; south on US-89 to US-50 at Salina; northwest on US-50 to I-15 at Scipio; north on I-15 to US-6 at Spanish Fork. Excludes all CWMUs. USGS 1:100,000 Maps: Maps: Delta, Manti, Nephi, Provo, Salina. Boundary questions? Call the Springville office, 801-491-5678.

Discussion: Rocky Mountain Goats, located on Mt. Nebo and Loafer Mountain, were established by a translocation of goats from the Tusher Mountains in 2007. Originally released on the Loafer Mt. WMA there are now approximately 50 animals with about 25+ on Loafer and 25+ on Mt. Nebo.

UNIT 11 Nine Mile, Range Creek

SPECIES Pronghorn, elk, antlerless elk and Rocky Mountain bighorn sheep

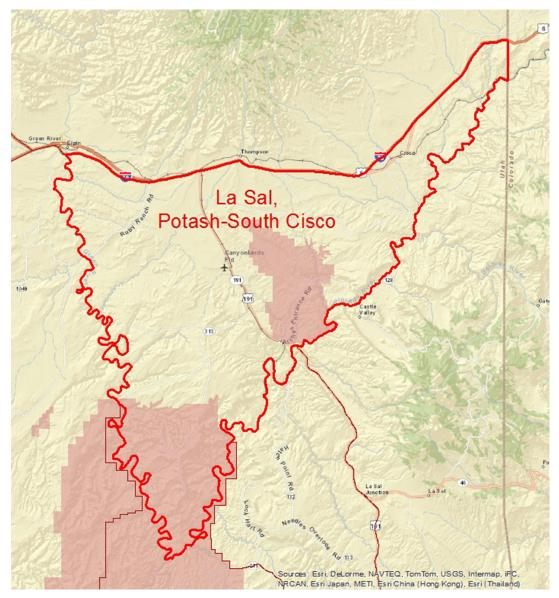


Rational: Very small change in the southeast corner of the Nine Mile boundary to accommodate a change in the Book Cliffs boundary that excludes the Green River valley. This will make Nine Mile/Book Cliff boundaries consistent for all species.

New boundary: Carbon, Duchesne, and Emery counties—Boundary begins at exit 164 on I-70 near the town of Green River; west on I-70 to US-6; north and west on US-6 to US-191; north on US-191 to Argyle Canyon Road; southeast on this road to Nine Mile Canyon Road; east on this road to its end near Bulls Canyon and Nine Mile Creek; east along this creek to the Green River; south along this river to Swasey's Boat Ramp and the Hastings Road; south on this road to SR-19; south and east on SR-19 to Exit 164 on 1-70 near the town of Green River. This hunt is comprised of all or largely private property. Hunters should acquire written permission from the landowner before applying for this hunt. Excludes all CWMUs. USGS 1:100,000 Maps: Huntington, Price, Seep Ridge. Boundary questions? Call Price office, 435-613-3700.

UNIT La Sal, Potash and La Sal, South Cisco

SPECIES Desert bighorn sheep and pronghorn

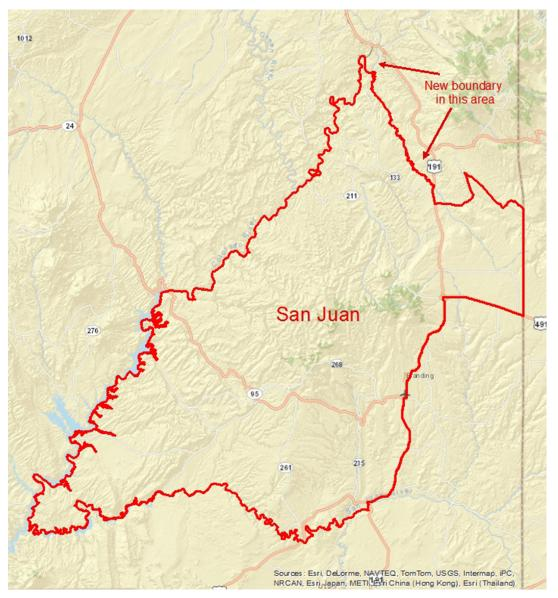


Rational: To correct and combine the boundary description and map to match two hunts in same area: La Sal, Potash (bighorn sheep) and La Sal, South Cisco (pronghorn)

New boundary: La Sal, Potash-South Cisco. Grand and San Juan counties—Boundary begins at I-70 and Green River; east along I-70 to the Utah-Colorado state line; south along the state line to the Colorado River; southwest along the Colorado River to the confluence with the Green River; north along the Green River to I-70. EXCLUDES ALL NATIONAL PARKS. USGS 1:100,000 Maps: La Sal, Moab, San Rafael Desert. Boundary questions? Call the Price office, 435-613-3700.

Discussion: Change name of both bighorn and pronghorn units to La Sal, Potash-South Cisco.

UNIT San Juan SPECIES Bull elk



Rational: Correct boundary description error and add boundary change to be consistent with deer unit boundaries. Map needs to match description.

New boundary: San Juan and Grand counties—Boundary begins at the confluence of the San Juan and Colorado rivers; north along the Colorado River to Kane Springs Creek; southeast along this creek to Hatch Wash; southeast along this wash to US-191; south on US-191 to the Big Indian road; east and north on this road to the Lisbon Valley road; southeast on this road to the Island Mesa road; east on this road to the Utah-Colorado state line; south on this state line to US-491; west on US-491 to US-191; south on US-191 to the San Juan River; west on this river to the Colorado River. EXCLUDES ALL NATIVE AMERICAN TRUST LANDS WITHIN THIS BOUNDARY. EXCLUDES ALL NATIONAL PARKS. EXCLUDES ALL CWMUS. USGS 1:100,000 Maps: Blanding, La Sal, Hite Crossing, Bluff. Boundary questions? Call the Price office, 435-613-3700.



GREGORY S. BELL Lieutenant Governor State of Utah DEPARTMENT OF NATURAL RESOURCES MICHAEL R. STYLER Executive Director Division of Wildlife Resources JAMES F. KARPOWITZ

Division Director

MEMORANDUM

Date: October 25, 2012

To: Wildlife Board and Regional Advisory Council Members

From: Scott McFarlane, Private Lands – Public Wildlife Coordinator

Subject: 2013 BUCK/BULL CWMU AND LANDOWNER ASSOCIATION RECOMMENDATIONS

The following is a summary of the 2013 Bucks and Bulls CWMU and Landowner Association recommendations. There are three types of applications received for the CWMUs: New, Renewal, and Change applications.

- 10 CWMUs required renewal for 2013.
- 8 applications were received for changes to current applications for permit number, splits, or season date changes.
- 4 CWMUS have moose permit reductions recommended by the DWR due to Limited Entry Unit reductions. 2 are split recommendations.
- There are 8 new applications:
 - \circ 2 due to >34% land ownership changes.
 - \circ 1 increased acreage > 34%
 - \circ 2 did not have CORs in 2012
 - \circ 3 Brand new applications
- 1 discontinued application- added to an adjoining CWMU
- 120 CWMUS for the 2013 hunting season.



Page 2 October 25, 2012 Subject:

The total recommended permits for 2013 are:

	PRIVATE PERMITS	PUBLIC PERMITS
BUCK DEER	1983	262
MANAGEMENT BUCK	4	1
DEER		
BULL ELK	903	137
BUCK PRONGHORN	74	53
BULL MOOSE	49	31
TOTALS	3013	484 (14%)

Please find attached a summary of the CWMU applications that require board action.

2012 LANDOWNER ASSOCIATION RECOMMENDATIONS

- 14 Landowner Association applications were received
- DWR recommends approval of 10 applications as submitted
- 4 are split recommendations with the Division

LOA NAME	SPECIES	PERMITS REQUESTE D	PERMITS QUALIFIED FOR	DIVISION RECOMMENDATION	REASON
Pahvant	Bull elk	7	5	5	Reduction in unit
Mountain LOA					permits
Paunsaugunt	Mgmt buck	4	3	3	Reduction in unit
Landowner	deer				permits
Wildlife Assoc.					
South Fork	Buck pronghorn	6	4	4	Reduction in unit
Sevier River					permits
LOA					
Indian Peaks	Bull elk	3 Premium	3	3	LOA wants premium
LOA					permits which are not allowed for by rule

2012 CWMU Changes, Renewals, and New Applications

2012 Change Applications

CWMU Name	Region	Permit Number Change	Season Date Change	Boundary Change
Park Valley	NR	<u>Pronghorn</u> - Change from	Deer 9/11 - 11-10	
		2 Total-1Private,1 Public to 3 Total-2Private,1 Public permit	Public hunt date to	
			first 5 days Oct. or	
			first 5 days Nov.	
Deseret	NR	Change <u>Deer</u> - from79 Total-66 Private,13 Public permits	Deer 9/11 - 11-10	Added 4,413 ac.
		to 89 Total-75 Private,14 Public permits	Elk Var. to Nov. 20	
		Elk-from 90 Total-71 Private, 19 Public permits		
		to 103 Total-82 Private, 21 Public permits		
Double Cone	NR	Change <u>Elk</u> - change bull elkPermit split		
		to 85:15, makes antlerless		
		split go to 25:75		
West Hills	NR	Deer-from 30 Total-27 Private,3 Public		Added 640 ac. St. Land
		to 30 T-26 Private, 4 Public permits		3% adj. factor
		Increase of 1 Public permit		
Twin Peaks-Goose	NR	<u>Elk-</u> from 7 Total-4 Public,3 Private		
Creek		to 8 total - 5 Private, 3 Public		
State Corner	NR	<u>Elk</u> - Increase bull permits		
		from 20 Total- 18 Private, 2 Public to		
		30 Total- 27 Private, 3 Public permits		
Hardscrabble	NR	Bull Elk-Change permits		Reduce acreage by
		and splits from 16 Total-14 Private, 2 public with 85:15 split		387 ac.
		to 20 Total-18 Private, 2 public permits with a 90:10 split.		
Summit Point	SE	Change Bull <u>Elk</u> permits form		
		8 Total-6 Private, 2 Public to 10 Total-8 Private, 2 Public		
		Change Bull Moose 2013 permits from 3 Total-2 Private,1 Public		
Broadmouth	NR	to 2 Total-1 Private,1 Public		
		2014 change from 3 Total- 2 Private, 1 Public to 1 Total- 1		
		Private, 0 Public as per DWR recommendation.		
		Change Bull Moose permits for 2014 Permits 3T-2Pr,1Pu to 1T-		
Bear Spring	NR	1Pr,0Pu as per DWR recommendation		
		Change Bull Moose permits for years 2013-2014 as per DWR		
South Canyon	NR	recommendation Split Recommendation		
		2013 from 3 Total-2 Private, 1 Public to 2 Total- 1 Private, 1		
		Public 2014 from 3 Total-2 Private,1 public to		
		1 Total- 1 Private, 0 Public permits.		
	1	Change Bull Moose permits for years 2013-2014 as per DWR		
Sharp Mountain	NR	recommendation Split Recommendation		
·	1	2013 from 3 Total-2 Private, 1 Public to 2 Total- 1 Private, 1		
	1	Public 2014 from 3 Total-2 Private,1 public to		
		1 Total- 1 Private, 0 Public permits.		

Renewals			
Johnson Mountain Ranch	SR	No changes from previous application	
Junction Valley	NR	No changes from previous application	
Rabbbit Creek	NR	Change on Pronghorn Permit #s for Years 1-2-3 2013 - 4 total permits 2 Private, 2 Public 2014-15 -3 total permits 2 Private,1Public	
Pine Canyon	NR	Public Deer hunt dates changed to November 1-5	
Wood Canyon	NR	Change to include Nov. Buck Deer Hunt Public Deer hunt dates changed to November 1-5	
Bastian Ranch	NR	Elk Variance Request to 11/10	
Cotton Thomas	NR	No changes	
Chrises Creek	CR	No changes	
Crab Creek	CR	Region Recommends Denial of Application	
Heartland West	CR	No changes from previous application	
New Applicat	ions		 <u>I</u>
Deer Creek	CR	had no COR for 2012	
Grazing Pasture	SR	Needs acreage variance to include elk. Previously grandfathered - land ownership changed	
JB Ranch	SE	Needs acreage variance to include elk. Previously grandfathered- land ownership changed	
Circle Bar Ranch	NE	New CWMU Region Recommends Denial of Application	
Crowfoot	NE	New CWMU	
Strawberry Ridge	NR	Added >34% acreage, Added Deer Permits, Added Bull Elk Permits	
Whites Valley	NR	No COR in 2012	
Sage Valley Outfitters	NR	New CWMU	

Coal Hollow Bench CWMU dropped- put into Deseret CWMU

2013 COOPERATIVE WILDLIFE MANAGEMENT UNITS

CENTRAL REGION

Chrises Creek			Private A	cres	8270	100 %		Public Acres	0	0 %
Unit # 16		CWM	<u>U Request</u>					DWR Recomm	endation (i	if Different
	Private	Public	Season Dates	Ratio			Private	Public Sea	son Dates	Ratio
DEER	9	1	9/11-11/10/2013	90:10						
Crab Creek			Private A	cres	10200	98 %		Public Acres	200	1.9 %
Unit # 16		CWM	<u>U Request</u>					DWR Recomm	endation (i	if Different)
	Private	Public	Season Dates	Ratio			Private	Public Sea	son Dates	Ratio
DEER	9	1	9/11-11/10/2013	90:10						
ELK	4	1	9/01-10/31/2013	80:20						
			n definable bounda					ecommends de		
between CWMU existing public ac lands. The trail a the CWMU will h	and WMA. ccess trail th acts as the r	North bo brough b	oundary follows the oth private and pul undary. Those hur	e blic nting on		100.0/		on past agreen	nents not o	complied
between CWMU existing public ac lands. The trail a the CWMU will h Deer Creek	and WMA. ccess trail th acts as the r	North bo nrough b north bo	oundary follows the oth private and pul undary. Those hur Private A	e blic nting on	6516	100 %	based	on past agreen	nents not o	0 %
between CWMU existing public ac lands. The trail a the CWMU will h	and WMA. ccess trail th acts as the r ount up to	North bo nrough b north bo <u>CWM</u>	oundary follows the oth private and pul undary. Those hur Private A <u>U Request</u>	e blic nting on cres		100 %	based with.	on past agreen Public Acres DWR Recomm	nents not o 0 nendation (i	0 %
between CWMU existing public ac lands. The trail a the CWMU will h Deer Creek Unit # 17	and WMA. ccess trail th acts as the r ount up to Private	North bo nrough b north bo <u>CWM</u> Public	oundary follows the oth private and pul undary. Those hur Private A <u>U Request</u> Season Dates	e blic nting on cres Ratio		100 %	based	on past agreen Public Acres DWR Recomm	nents not o	0 %
between CWMU existing public ac lands. The trail a the CWMU will h Deer Creek Unit # 17 DEER	and WMA. ccess trail th acts as the r ount up to	North bo nrough b north bo <u>CWM</u>	oundary follows the oth private and pul undary. Those hur Private A <u>U Request</u> Season Dates	e blic nting on cres		100 %	based with.	on past agreen Public Acres DWR Recomm	nents not o 0 nendation (i	0 %
between CWMU existing public ac lands. The trail a the CWMU will h Deer Creek Unit # 17	and WMA. ccess trail th acts as the r ount up to Private	North bo nrough b north bo <u>CWM</u> Public	oundary follows the oth private and pul undary. Those hur Private A <u>U Request</u> Season Dates	e blic nting on cres Ratio		100 %	based with.	on past agreen Public Acres DWR Recomm	nents not o 0 nendation (i	0 %
between CWMU existing public ac lands. The trail a the CWMU will h Deer Creek Unit # 17 DEER	and WMA. ccess trail th acts as the r iunt up to Private 12	North be north be <u>CWM</u> Public 2	oundary follows the oth private and pul undary. Those hur Private A <u>U Request</u> Season Dates 9/11-11/10/2013	e for the second		100 %	based with.	on past agreen Public Acres DWR Recomm	nents not o 0 nendation (i	0 %
between CWMU existing public ac lands. The trail a the CWMU will h Deer Creek Unit # 17 DEER TURKEY	and WMA. ccess trail th acts as the r iunt up to Private 12	North bo north bo <u>CWM</u> Public 2 0	oundary follows the oth private and pul undary. Those hur Private A <u>U Request</u> Season Dates 9/11-11/10/2013 2nd Saturday in	e for the second	6516		based with.	on past agreen Public Acres <u>DWR Recomm</u> Public Sea	0 0 nendation (i son Dates	0 % if Different Ratio
between CWMU existing public ac lands. The trail a the CWMU will h Deer Creek Unit # 17 DEER TURKEY Heartland West	and WMA. ccess trail th acts as the r iunt up to Private 12	North bo north bo <u>CWM</u> Public 2 0	oundary follows the oth private and pul undary. Those hur Private A <u>U Request</u> Season Dates 9/11-11/10/2013 2nd Saturday in Private A	e for the second	6516		based with.	on past agreen Public Acres <u>DWR Recomm</u> Public Sea Public Acres <u>DWR Recomm</u>	0 0 nendation (i son Dates	0 % <u>if Different</u> Ratio

NORTHEASTERN REGION

Circle Bar Ranch			Private A	cres	9417 100 9			Public Ac	res	0	0 %
Unit # 8		CWM	IU Request					DWR Rec	commenda	ation (i	f Different)
	Private	Public	Season Dates	Ratio			Private	Public	Season D	Dates	Ratio
DEER	9	1	9/11-11/10/2013	90:10							
PRONGHORN	1	1	9/01-10/31/2013	60:40							
							land pa shall n achiev deer C acres o	ist and reg arcels that ot be cons e the 5,000 WMU the a of non-hun	adjoin co sidered co) acre mir applicant ntable pro	orner-fontigu nimum has us perty	to-corner ous - to n for a
							contai	ning reside	ences on	a co	
Crowfoot			Private A	cres	5447	100 %	contail	Public Ac		a co 0	0 %
Crowfoot Unit # 8		CWM	Private A	cres	5447	100 %	contail	Public Ac	res	0	0 % f Different)
	Private	<u>CWM</u> Public		cres Ratio	5447	100 %	Private	Public Ac	res	0 ation (i	

Bastian Ranch			Private A	cres	8726	94 %		Public Ac	res	537	5.8 %
Unit # 4		CWM	<u>IU Request</u>					<u>DWR Re</u>	commenc	lation (i	f Different
	Private	Public	Season Dates	Ratio			Private	Public	Season	Dates	Ratio
DEER	9	1	9/11-11/10/2013	90:10							
ELK	9	1	9/11-11/10/2013	90:10							
MOOSE	2	2	9/01-10/31/2013	60:40							
Canyon Wilderne	ess. 488 ac	res not p	ess to Wheat Grass bosted. CWMU ha II 9/11 - 11/10, Divi	S							
Bear Springs			Private A	cres	12459	%		Public Ac	res		%
Unit # 3		CWM	<u>1U Request</u>					<u>DWR Re</u>	commenc	lation (i	f Different
	Private	Public	Season Dates	Ratio			Private	Public	Season	Dates	Ratio
DEER	9	1	9/11-11/10/2013	90:10							
ELK	9	1	9/01-11/20/2013	90:10							
MOOSE	1	1	9/01-10/31/2013	60:40							
Division in agree		k seaso	n variance till 9/01-								
Broadmouth			Private A	cres	10337	100 %		Public Ac		0	0 %
Unit # 3			<u>IU Request</u>								f Differen
	Private	Public		Ratio			Private	Public	Season	Dates	Ratio
DEER	18	2	9/11-11/10/2013	90:10							
ELK	3	1	9/01-10/31/2013	90:10							
MOOSE	1	1	9/01-10/31/2013	60:40							
TURKEY	1	1	2nd Saturday in	50:50							
							additio seasor 8/16/20	VMU was nal moos n by the W 12 keepir thin rule.	e permit /ildlife Bo	for the bard on	2012
Cotton Thomas			Private A	cres	11110	94 %		Public Ac	res	720	6.1 %
Unit # 1		<u>CWN</u>	<u>IU Request</u>					<u>DWR Re</u>	commend	lation (i	f Different
		Public	Season Dates	Ratio			Private	Public	Season	Dates	Ratio
	Private	i ubiic	Coucon Dates	riadio							

Deseret			Private A	cres	205190	93 %		Public Acres 14700 6.7 %
Unit # 4		<u>CWN</u>	IU Request					DWR Recommendation (if Different
	Private	Public	Season Dates	Ratio)		Private	Public Season Dates Ratio
DEER	75	14	9/11-11/10/2013	90:1	C			
ELK	82	21	9/01-11/20/2013	85:1	5			
MOOSE	2	1	9/01-10/31/2013	60:4	C			
PRONGHORN	39	31	9/01-10/31/2013	60:4	0			
Compensation for buck pronghorn a			: land - 6 deer, 5 el n.	k, 2				
Double Cone			Private A	cres	5329	55 %		Public Acres 4365 45 %
Unit # 1		CWN	IU Request					DWR Recommendation (if Different
	Private	Public	Season Dates	Ratio)		Private	Public Season Dates Ratio
ELK	4	3	9/01-10/31/2013	85:1	5			
Compensation fo not posted	or inclusion	of public	and - 2 elk. 1,12	0 acre	5			
Hardscrabble			Private A	cres	15993	100 %		Public Acres 0 0 %
Unit # 5			IU Request					DWR Recommendation (if Different
	Private	Public	Season Dates	Ratio)		Private	Public Season Dates Ratio
DEER	18	2	9/11-11/10/2013	90:10	C			
ELK	18	2	9/01-10/31/2013	90:1	C			
MOOSE	2	1	9/01-10/31/2013	60:4	C			
Junction Valley			Private A	cres	22347	100 %		Public Acres 0 0 %
Unit # 1			IU Request					DWR Recommendation (if Different
	Private	Public	Season Dates	Ratio			Private	Public Season Dates Ratio
DEER	54	6	9/11-11/10/2013	90:10	C			
ELK	2	1	9/01-10/31/2013	90:10	D			
Park Valley			Private A	cres	11780	100 %		Public Acres 0 0 %
Unit # 1		<u>CWN</u>	IU Request					DWR Recommendation (if Different
	Private	Public	Season Dates	Ratio)		Private	Public Season Dates Ratio
DEER	9	1	9/11-11/10/2013	90:1	0			
PRONGHORN	2	1	9/01-10/31/2013	90:10	C			
Pine Canyon			Private A	cres	5005	100 %		Public Acres 0 0 %
Unit # 4		<u>CWN</u>	IU Request					DWR Recommendation (if Different
	Private	Public	Season Dates	Ratio)		Private	Public Season Dates Ratio
DEER	18	2	9/11-11/10/2013	90:1	C			

Rabbit Creek			Private A	Acres	7588	93 %		Public Acres 560 6.9 %
Unit # 2		<u>CWN</u>	IU Request					DWR Recommendation (if Differen
	Private	Public	Season Dates	Ratio			Private	Public Season Dates Ratio
PRONGHORN	2	2	9/01-10/31/2013	60:40				
These trade land	ls will provid f state land	de acces that is c	ovided as trade lan s for the public to otherwise land lock rade.					
Sage Valley Outf	itters		Private A	Acres	4998	89 %		Public Acres 640 11 %
Unit # 1		CWN	IU Request					DWR Recommendation (if Differen
	Private	Public	Season Dates	Ratio			Private	Public Season Dates Ratio
DEER	8	2	9/11-11/10/2013	90:10				
Sharp Mountain			Private A	Acres	10800	100 %		Public Acres 0 0 %
Unit # 3			IU Request					DWR Recommendation (if Differen
	Private	Public	Season Dates	Ratio			Private	Public Season Dates Ratio
DEER	18	2	9/01-10/31/2013	90:10				
MOOSE	2	1	9/01-10/31/2013	60:40			1	
South Canyon			Private A	Acres	23300	98 %		Public Acres 480 2.0 %
Unit # 3			IU Request					DWR Recommendation (if Differen
	Private	Public	Season Dates	Ratio			Private	Public Season Dates Ratio
DEER	18	2	9/11-11/10/2013	90:10				
ELK	9	1	9/01-10/31/2013	90:10				
MOOSE	2	1	9/01-10/31/2013	60:40			1	
State Corner			Private A	Acres	14006	100 %		Public Acres 0 0 %
Unit # 6		<u>CWN</u>	IU Request					DWR Recommendation (if Differen
	Private	Public	Season Dates	Ratio			Private	Public Season Dates Ratio
DEER	27	3	9/01-10/31/2013	90:10				
ELK	27	3	9/01-10/31/2013	90:10				
MOOSE	1	1	9/01-10/31/2013	60:40				
Strawberry Ridge	9		Private A	Acres	24043	100 %		Public Acres 0 0%
Unit # 2			IU Request	_				DWR Recommendation (if Differen
	Private	Public	Season Dates	Ratio			Private	Public Season Dates Ratio
DEER	18	2	9/11-11/10/2013	90:10				
ELK	25	3	9/01-10/31/2013	90:10				
MOOSE	1	2	9/01-10/31/2013	60:40				
PRONGHORN	4	3	9/01-10/31/2013	60:40				

Twin Peaks/Goo	se Creek		Private A	cres	5128	33 %		Public Ac	cres	10400	67 %
Unit # 1		<u>CWN</u>	<u>1U Request</u>					<u>DWR Re</u>	comme	endation (i	if Different)
	Private	Public	Season Dates	Ratio			Private	Public	Seas	on Dates	Ratio
ELK	5	3	9/01-10/31/2013	90:10)						
Compensation f posted and 2 el		of public	c land 6,115 acres	not							
West Hills			Private A	cres	21374	97 %		Public Ac	cres	640	2.9 %
Unit # 1		CWM	<u>1U Request</u>					<u>DWR Re</u>	comme	endation (i	if Different)
	Private	Public	Season Dates	Ratio			Private	Public	Seas	on Dates	Ratio
DEER	26	4	9/11-11/10/2013	90:10)						
Whites Valley			Private A	cres	8504	96 %		Public Ad	cres	320	3.6 %
Unit # 1		CWM	<u>1U Request</u>					<u>DWR Re</u>	comme	endation (i	if Different)
	Private	Public	Season Dates	Ratio			Private	Public	Seas	on Dates	Ratio
DEER	17	3	9/11-11/10/2013	90:10)						
Compensation f	or inclusion	of public	c land - 1 deer				No CV 2013	VMU in 20	12, ne	w applica	tion for
Wood Canyon			Private A	cres	10868	100 %		Public Ac	cres	0	0 %
Unit # 4		CWM	<u>1U Request</u>					<u>DWR Re</u>	comme	endation (i	if Different)
	Private	Public	Season Dates	Ratio			Private	Public	Seas	on Dates	Ratio
DEER	9	1	9/11-11/10/2013	90:10)						

SOUTHEASTERN REGION

J.B. Ranch			Private A	cres	9162	100 %		Public Ac	res	0	0 %
Unit # 13	CWMU Request							DWR Recommendation (if Different)			
	Private	Public	Season Dates	Ratio			Private	Public	Season	Dates	Ratio
DEER	18	2	9/01-10/31/2013	90:10							
ELK	6	1	9/01-10/31/2013	80:20							
							includ	needs vai e elk. Divis ittee agree	sion and	ĊWMU	advisory
Summit Point			Private A	cres	37586	100 %		Public Ac	res	0	0 %
Summit Point Unit # 14		<u>CWN</u>	Private A I <u>U Request</u>	cres	37586	100 %				-	0 % f Different)
	Private	<u>CWN</u> Public		cres Ratio	37586	100 %	Private			ation (it	- /-
	Private 27		I <u>U Request</u> Season Dates	Ratio	37586	100 %	Private	DWR Red	commend	ation (it	f Different)

SOUTHERN REGION

ELK

17

Grazing Pasture Unit # 25		<u>CWM</u>	Private A I <u>U Request</u>	Private Acres uest		6700 97 %		Public Acres 240 DWR Recommendation			3.5 % (if Different)
	Private	Public	Season Dates	Ratio			Private	Public	Seaso	n Dates	Ratio
DEER	8	2	9/11-11/10/2013	90:10							
ELK	4	1	9/01-10/31/2013	80:20							
Compensation fo	or inclusion	of public	land - 1 deer.				CWMU	needs ap	proval	for acre	age
								•			n and h agree to
Johnson Mounta	in Ranch		Private A	cres	13200	100 %	CWMU	advisory	commit		
Johnson Mounta Unit # 25	in Ranch	-	Private A I <u>U Request</u>	cres	13200	100 %	CWMU	advisory ce. Public Ac	res	0	h agree to
	in Ranch Private	-		cres Ratio	13200	100 %	CWMU	advisory ce. Public Ac	res	0	h agree to

2 9/01-10/31/2013 90:10